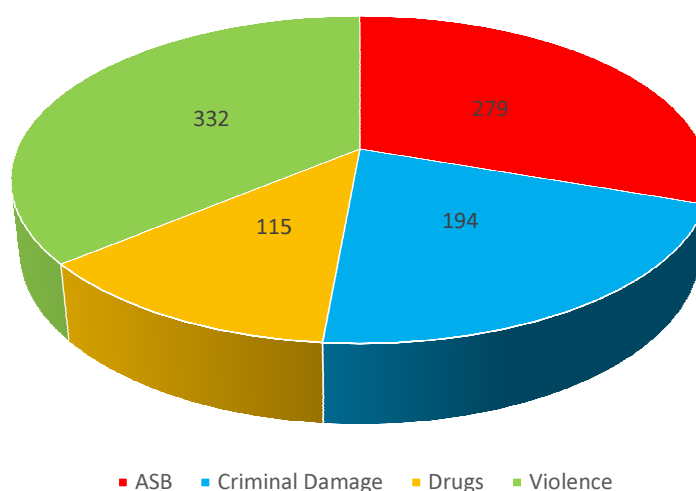


Statistics for DT11 for inclusion in the Cumulative Impact Policy (01/01/2012 – 28/10/2014)

**Pie Graph Representing the number of occurrences by type,
raised between 01/01/2012 - 28/10/2014**



Occurrence	Number of Occurrences between 01/01/2012 - 28/10/2014
ASB	279
Criminal Damage	194
Drugs	115
Violence	332
Total:	920

Street Position	2012	2013	2014
1	Manchester Road (58)	Manchester Road (75)	Manchester Road (65)
2	County Road (46)	County Road (42)	Country Road (37)
3	Ocotal Way (45)	Broad Street (34)	Roseberry Street (26)
4	Broad Street (23)	Ocotal Way (25)	Ocotal Way (25)
5	Roseberry Street (18)	Roseberry Street (24)	Broad Street (17)

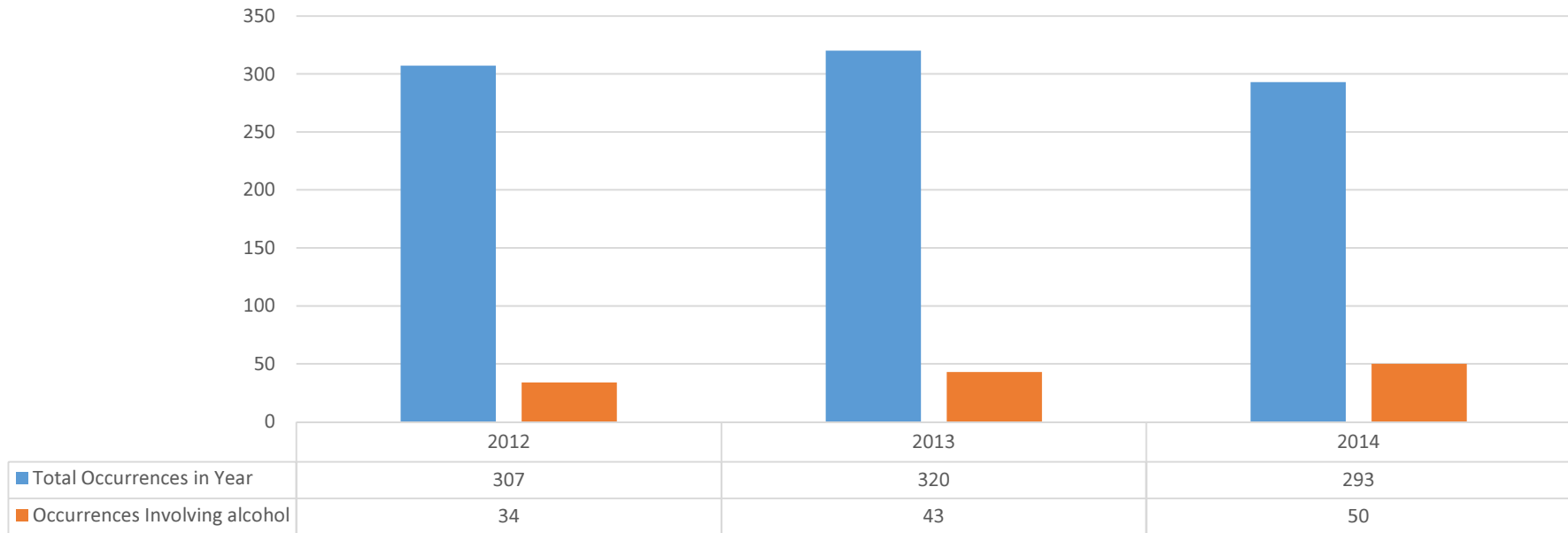
Top 4 Premises Per Year

2012	
Premises	No of Occurrences
TESCO STORES LTD	35
TRANSFER BRIDGE INDUSTRIAL ESTATE	5
STATION ROAD	5
ST JOHNS HOUSE	4
TAP & BARREL	3
JDS PROPERTY GROUP	3
GREAT WESTERN HOTEL	3

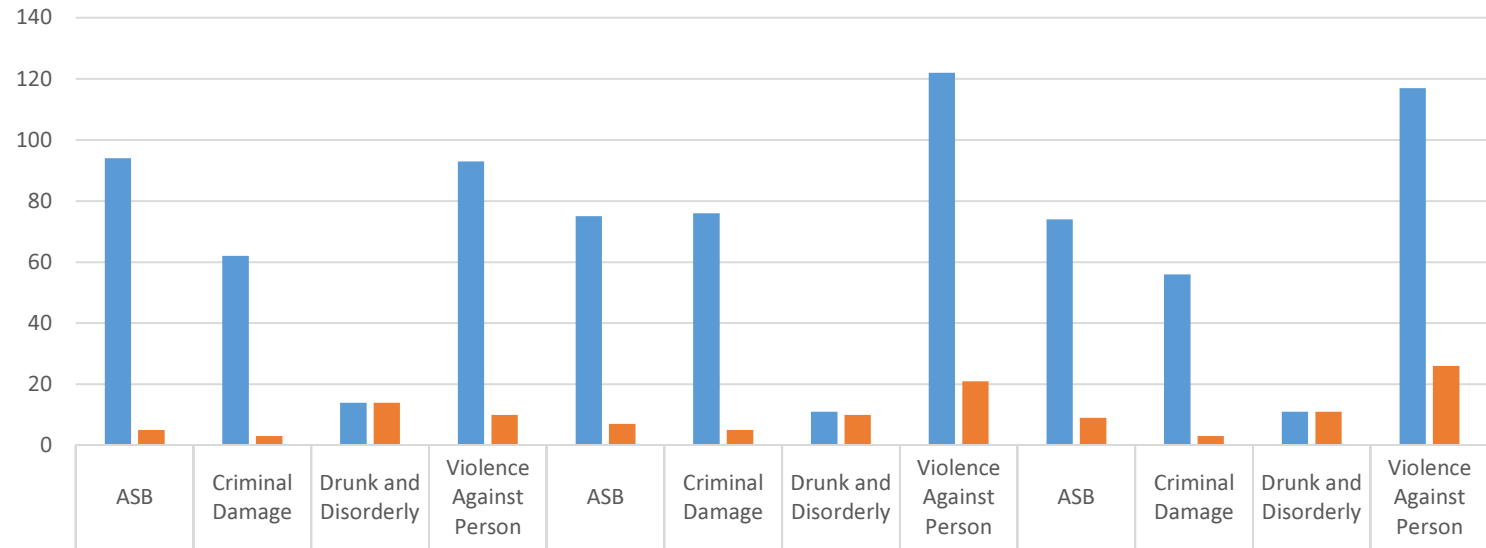
2013	
Premises	No of Occurrences
TESCO STORES LTD	18
STATION ROAD	7
TRANSFER BRIDGE INDUSTRIAL ESTATE	5
COCKRAM COURT, 11	3
ST JOHNS HOUSE	3
TAP & BARREL	3
ISAMBARD PLACE	3

2014	
Premises	No of Occurrences
TESCO	18
AMBER COURT	5
STATION ROAD	5
TAP & BARREL	3
ST JOHNS HOUSE, 4	3
COUNTY VIEW GUEST HOUSE	2
KUBUS POLSKI SKLEP	2
THE QUEENS TAP,74	2
OPEN HANDS CHRISTIAN FELLOWSHIP	2

Comparison between Total Number of Occurrences per Year Vs. Total No. of Occurrences where NICL qualifier for Alcohol was present



No. of Occurrences per Type involving the NICL Qualifier



■ Total Occurrence No. per Type

■ No of Occurrence involving alcohol

■ Total Occurrence No. per Type

■ No of Occurrence involving alcohol

Occurrence Type:	ASB
-------------------------	-----

Year	Number of Occurrences	Top 5 Streets (No. of Occurences)	Peak Time	Peak Day	Peak Month	Avg Per Month
2012	94	County Road (18) Manchester Road (13) Broad Street (12) Ocotal Way (11) Roseberry Street (8)	14:00 - 15:30 and 20:00 - 22:00	Friday and Saturday	January (14)	8
2013	75	Manchester Road / Broad Street (14) Roseberry Street (7) Ocotal Way/County Road (6) Station Road (5) Graham Street (3)	15:30 - 22:30	Sunday and Monday	July (10)	6
2014 (01/01/2014 - 28/10/2014)	74	Manchester Road (20) Ponting Street (8) Broad Street/County Road (6) Colbourne Street (5) Roseberry Street (4)	14:00 - 16:00, 18:00 - 20:00 and 23:00 - 01:30	Friday Night - Saturday, Sunday Evening, Monday Afternoon	July / September (13)	7

Occurrence Type:	Criminal Damage
-------------------------	-----------------

Year	Number of Occurrences	Top 5 Streets (No. of Occurrences)	Peak Time	Peak Day	Peak Month	Avg Per Month
2012	62	County Road (10) Manchester Road / Ponting Street (6) Ocotal Way (5) Broad Street / Graham Street (4) Haydon Street / Aylesbury Street / Elmina Road (3)	22:30 - 06:30	Friday Night - Saturday Morning, Sunday Night - Monday Morning	April (8)	5
2013	76	Manchester Road (15) Station Road / Roseberry Street (8) County Road (7) Broad Street (6) Ocotal Way / Aylesbury Street (5)	22:30 - 05:30	Sunday Morning, Sunday Evening into Monday Morning	August (16)	6
2014	56	Manchester Road / Roseberry Street / County Road / Graham Street (6) Ocotal Way / Gladstone Street (5) Colbourne Street / Broad Street (4) Station Road (3) Ponting Street (2)	23:00 - 05:30	Saturday Night - Sunday Morning, Sunday Night - Monday Morning, Monday Night - Tuesday Morning	September (8)	6

Occurrence Type:	Drunk & Disorderly
-------------------------	--------------------

Year	Number of Occurrences	Top 5 Streets (No. of Occurrences)	Peak Time	Peak Day	Peak Month	Avg Per Month
2012	14	Manchester Road (7) Ocotol Way (4) Colbourne Street, Wellington Street, Ponting Street (1)	19:00 - 22:30	Monday Night - Tuesday Morning	July (3)	1
2013	11	Manchester Road (3) Broad Street (2) Corportation Street / County Road / Milford Street / Roseberry Street / Graham Street / Gloucester Street (1)	Two specific peaks at 17:30 and 00:30	No Peak	February (3)	1
2014	11	Manchester Road (3) Ponting Street / Elmina Road (2) Station Road / Wellington Street / County Road / Broad Street (1)	00:00 - 03:30	Saturday and Sunday	January / April / June / October (2)	2

Occurrence Type:	Violence Against Person (VAP)
-------------------------	----------------------------------

Year	Number of Occurrences	Top 5 Streets (No. of Occurrences)	Peak Time	Peak Day	Peak Month	Avg Per Month
2012	93	Manchester Road (25) County Road (17) Ocotal Way (12) Aylesbury Street (6) Graham Street / Roseberry Street (5)	No Peak	All day Sunday, Monday Evening	January (15)	8
2013	122	Manchester Road (31) County Road (25) Ocotal Way (11) Roseberry Street (8) Broad Street / Station Road (7)	18:30 - 23:30	Saturday and Sunday, Thursday evening	November (18)	10
2014	117	Manchester Road (32) Roseberry Street (16) County Road (14) Ocotal Way (10) Graham Street (6)	14:30 - 17:30	No Peak	July (22)	12