

## **Cumulative Impact Policy Summary for Broadgreen Area**

The Broadgreen area is a culturally diverse residential area of Swindon close to the town centre. Within the area of Broadgreen there are thirteen off licences operating with eight of those being on Manchester Road (a road that measures approx 0.4 miles in length). Most operate between 0600 – 2300hrs with one being open and serving alcohol 24 hours a day. The off licence stores predominant focus is the sale of alcohol and the alcohol displays take up a large amount of the shop floor space with single cans of alcohol being available for purchase.

The area suffers from alcohol related anti social behaviour, crime and disorder. The police believe that this is exacerbated by the off licences attracting street drinkers to the area.

Whilst many of the main street drinkers have ASBO's banning them from consuming alcohol in the Borough of Swindon and many are also banned from entering the town centre, the presence of such a propensity of alcohol outlets is making it increasingly difficult to manage. New groups of individuals are also congregating in the area. It is known that many are purchasing alcohol in Broadgreen and consuming it in the area. Broadgreen has numerous alleyways where street drinkers feel they are able to consume alcohol without attracting the attention of police. Unfortunately these alleyways back onto residential premises leaving the local residents affected by their behaviour.

The area is currently a designated public place (DPPO) for the purposes of controlling alcohol related anti social behaviour in the area which allows a police officer to remove alcohol from a person who is believed to be drinking in the area. DPPOs are only implemented on areas which have a problem with alcohol related crime and anti social behaviour.

As well as the use of a DPPO (now a Public Space Protection Order under the ASB Crime and Policing Act 2014) Wiltshire Police have also conducted operations with partner agencies at the licensed premises in this area in an effort to ensure compliance, police have objected to new licence applications and have submitted a review of a premises licence in relation to an off licence that has been witnessed to serve a well known street drinker and breach the mandatory condition of the sale of alcohol below the cost of duty plus VAT.

All of the off licences in this area have been provided with advice and guidance on serving to those who are drunk and have been given details of known street drinkers who they should avoid selling alcohol to in order to uphold the licensing objectives.

Despite this work reported alcohol related crime has risen in the area. There has been an increase in the number of offences within the area and most significantly in the last 2 years from 174 occurrences in 2012 to 226 in 2014. The percentage of crimes involving alcohol has also increased from the lowest in 2011 at 11.29% to 17.42% in 2014.

There has been an increase in crimes of assault occasioning actual bodily harm from 33 offences in 2013 with 7 involving alcohol and in 2014 44 offences with 11

involving alcohol. A similar pattern can be seen with the offence of drunk and disorderly. In 2014 there were 8 crimes and in 2013 there were just 3.

Wiltshire Police request that a cumulative impact area (CIA) is considered for the area of Broadgreen as defined in Map 1 below.

This is requested by the police in order that a proactive stance can be taken in the effort to reduce the harm that alcohol can cause, not only to individuals but also to the community as a whole, with the police focus being on crime, disorder and ASB. A CIA will assist in controlling the off licences that currently exist in the area, but will also enable authorities to protect the area from further licence applications in the future that would be likely to add to the problem, given that the area is currently saturated with off licences.

The main focus for the policy should be off licences. In relation to specifying licensable hours, because alcohol related offences occur in this area throughout the day and night police believe that the restriction should cover all applications regardless of intended hours of operation.

The area that should be specifically covered is highlighted on map 1.

The area contains the following streets

Bathurst Road

Broad street

Manchester Road

Elmina Road

Colbourne Street

Gooch Street

Station Road

Corporation Street

Aylesbury Street

Haydon Street

Alfred Street

Ponting Street

Gladstone Street

Salisbury Street

Graham Street

Roseberry Street

County Road

## Cumulative Impact Policy – Broadgreen (DT11)

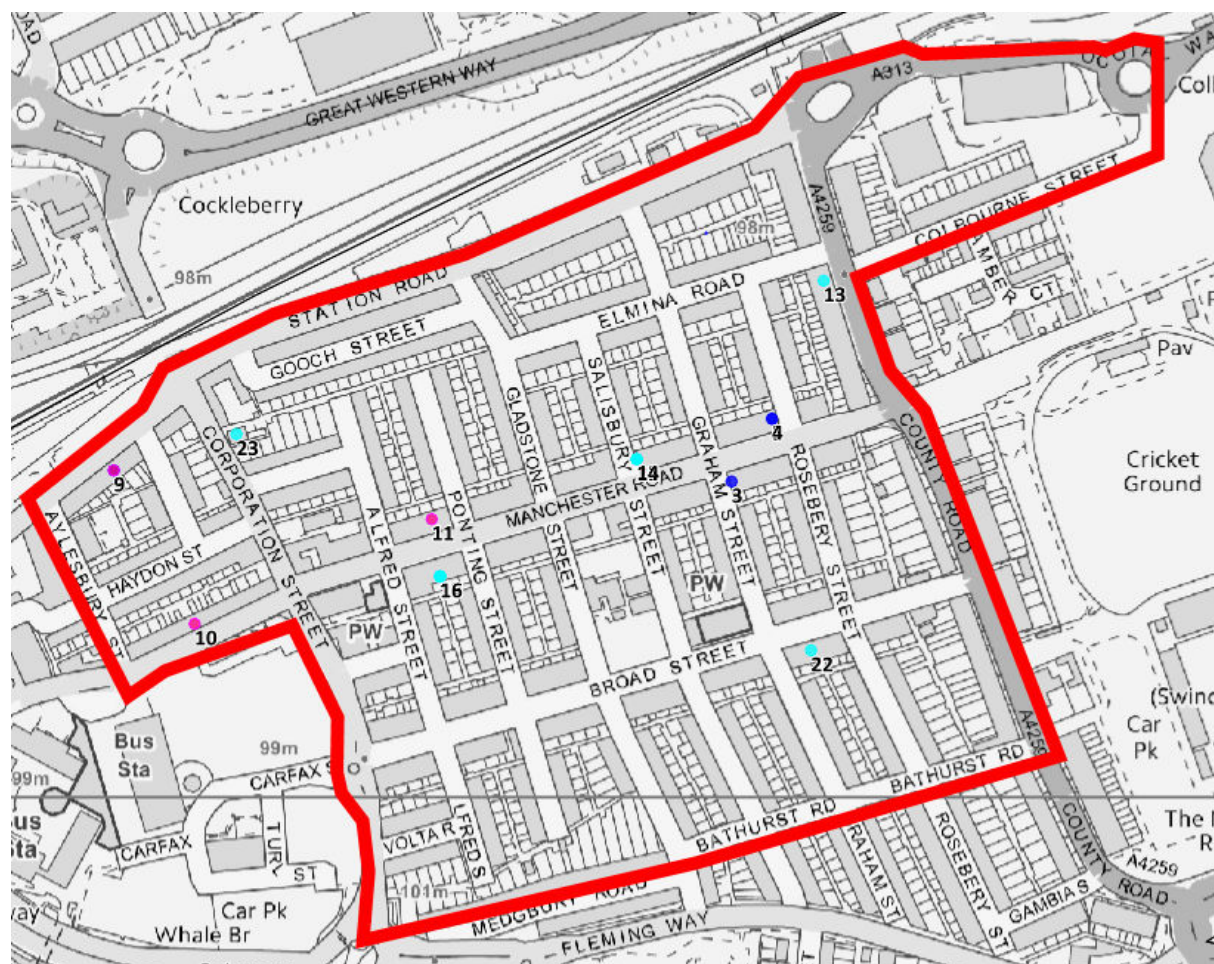
### Methodology

Figures have been obtained regarding offences between 01/01/2009 and 31/12/2014 which contain either ASB, Drug, Criminal Damage or Violence for the police beat code DT11 (Broadgreen). These figures are to support the application for the Cumulative Impact Policy.

This data was cleaned remove any duplicates in the data and incidents that were under the no crime reason heading: ""Recorded in Error", "No offence Committed", "Part of a crime already recorded", "Crime committed outside force area" were deleted. The data was then further filtered to include only those incidents that occurred within the proposed Cumulative Impact Policy area (see Map 1 below).

The statistics DO include Crime Related Incidents.

### Map 1. Proposed Cumulative Impact Policy Area



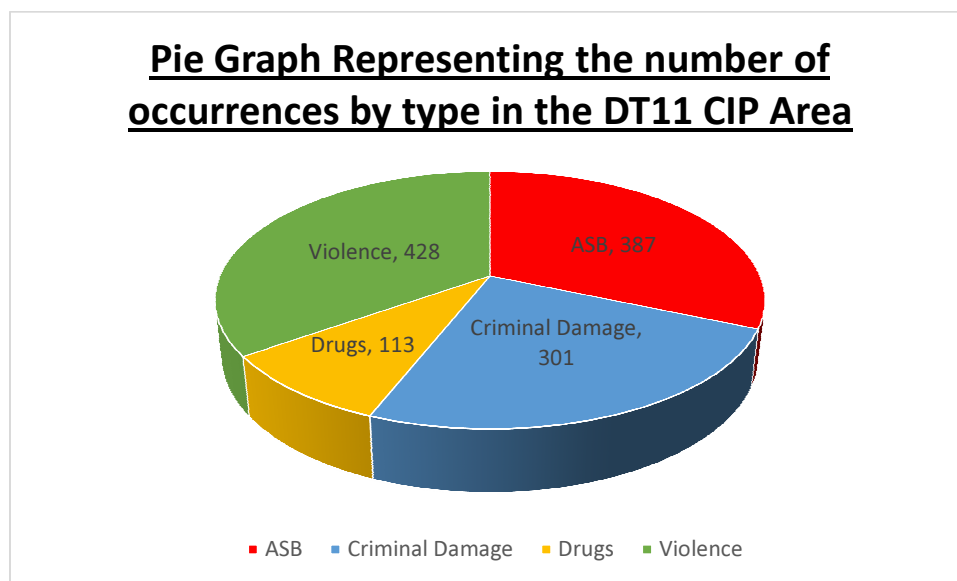
<span style="color: blue;">●</span> Pub, Club or Bar	<span style="color: magenta;">●</span> Takeaway	<span style="color: cyan;">●</span> Off licence
--	---	---

**Note. Please see Appendix 1 for list of all premises above**

**Table 1. Overview of Statistics for the DT11 Community Impact Policy Area**

Day	Number of Offences within proposed CIP Area						Total No. of Offences during each time period over 6 years
	2009	2010	2011	2012	2013	2014	
Monday	23	25	18	15	32	20	133
Tuesday	22	23	26	24	33	24	152
Wednesday	28	29	27	17	27	21	149
Thursday	29	31	23	29	25	30	167
Friday	31	30	37	32	31	45	206
Saturday	46	30	34	31	40	42	223
Sunday	29	38	31	26	31	44	199
Total Occurrences in Year	208	206	196	174	219	226	

**Chart 3. Pie Graph Representing the number of ASB, Criminal Damage, Drug and Violence Against the Person occurrences within the proposed Cumulative Impact Policy Area**



Occurrence	Total Incidents 01/01/2009 – 31/12/2014
ASB	387
Criminal Damage	301
Drugs	113
Violence	428
<b>Total Offences:</b>	<b>1229</b>

Please note for the purposes of the above table ASB includes Drunk and Disorderly

**Table 2. Overview of Statistics for 5 years including the percentage reported as involving alcohol**

Year	Total No. Stats Classes recorded	% involving alcohol	Time Period 1 (00:00:00 – 05:59:59)		Time Period 2 (06:00:00 – 11:59:59)		Time Period 3 (12:00:00 – 17:59:59)		Time Period 4 (18:00:00 – 23:59:59)	
			Total No.	No. Involving Alcohol	Total No.	No. Involving Alcohol	Total No.	No. Involving Alcohol	Total No.	No. Involving Alcohol
2009	148	17.57%	39	20.51%	8	0%	33	9.1%	68	22.1%
2010	136	16.91%	18	28%	19	5.26%	41	12.2%	58	20.7%
2011	124	11.29%	19	21.05%	8	0%	47	4.23%	50	16%
2012	103	13.59%	25	16%	0	0%	28	7.14%	41	19.51%
2013	149	12.08%	30	16.66%	23	8.69%	37	8.1%	59	13.56%
2014	155	17.42%	41	21.95%	16	18.75%	43	9.30%	55	20%

**Table 3. Count of Stats Classifications for 2009 also split into time zones**

Offence Classification	Total No.	No. Involving Alcohol	Time Period 1		Time Period 2		Time Period 3		Time Period 4	
			Total No.	No. Involving Alcohol	Total No.	No. Involving Alcohol	Total No.	No. Involving Alcohol	Total No.	No. Involving Alcohol
Attempt murder	1	0	0	0	0	0	0	0	1	0
Threats to kill	1	0	0	0	0	0	0	0	1	0
Wounding with intent to do GBH Section 18	2	1	1	1	0	0	0	0	1	0
Malicious Wounding:- Wounding or Inflicting grievous bodily harm (without intent Section 20)	1	0	0	0	0	0	1	0	0	0
Assault occasioning actual bodily harm (Section 47)	37	9	17	4	1	0	6	1	13	4
Possess an offensive weapon	1	0	0	0	1	0	0	0	0	0
DO NOT USE - Racially or religiously aggravated assault/actual bodily harm (Section 47)	1	0	0	0	0	0	0	0	1	0
DO NOT USE - Racially or religiously aggravated putting people in fear of violence (Sec 4 Harassment)	1	0	0	0	1	0	0	0	0	0
Theft other	1	0	0	0	0	0	1	0		0
Arson not endangering life	2	0	1	0	0	0	0	0	1	0
Criminal damage to a vehicle - over £5000	1	0	0	0	0	0	0	0	1	0
Affray	2	2	1	1	0	0	0	0	1	1
DO NOT USE - Racially or religiously aggravated fear of violence - words or writing (Sec 4 POA)	1	0	1	0	0	0	0	0	0	0
Possession Class A drug	3	0	0	0	1	0	1	0	1	0
Possess class B controlled drug - cannabis	7	0	1	0	2	0	2	0	2	0
Possession Class C drug (NOT Cannabis)	1	0	0	0	0	0	1	0	0	0
Assault a constable in the execution of his / her duty	2	2	0	0	0	0	0	0	2	2
Common assault (S39) and assault without injury (Class 105A)	18	6	2	1	0	0	4	0	12	5
Fear or provocation of violence (S4 POA)	2	1	1	0	0	0	1	1		0
Harassment, alarm or distress (S5 POA)	4	2	2	1	0	0	0	0	2	1
Vehicle interference/tampering - motor vehicle	2	0	0	0	0	0	1	0	1	0
Criminal damage to a dwelling - under £5000	13	1	4	0	1	0	2	0	6	1

Criminal damage to other building - under £5000	2	0	0	0	0	0	1	0	1	0	
Criminal damage to a vehicle - under £5000	23	2	4	0	0	0	8	1	11	1	
Criminal damage to other property - under £5000	17	0	3	0	1	0	4	0	9	0	
Racially/religiously aggravated criminal damage to a vehicle - value under £5000	1	0	0	0	0	0	0	0	1	0	
Harassment (S2 Harassment Act 1997)	1	0	1	0	0	0	0	0	0	0	
Total Number	Percentage Involving Alcohol	148	17.57%	39	20.51%	8	0%	33	9.1%	68	22.1%

**Table 4. Count of Stats Classifications for 2010 also split into time zones**

[illegible]



Harassment, alarm or distress (S5 POA)	1	0	0	0	0	0	1	0	0	0	
Drunk and disorderly in a public place	10	10	1	1	1	1	4	4	4	4	
Criminal damage to a dwelling - under £5000	11	0	0	0	2	0	3	0	6	0	
Criminal damage to other building - under £5000	4	0	0	0	2	0	0	0	2	0	
Criminal damage to a vehicle - under £5000	14	2	5	2	0	0	1	0	8	0	
Criminal damage to other property - under £5000	13	3	5	1	2	0	2	0	4	2	
Total Number	Percentage Involving Alcohol	136	16.91%	18	28%	19	5.26%	41	12.2%	58	20.7%

**Table 5. Count of Stats Classifications for 2011 also split into time zones**

Offence Classification	Total No.	No. Involving Alcohol	Time Period 1		Time Period 2		Time Period 3		Time Period 4	
			Total No.	No. Involving Alcohol	Total No.	No. Involving Alcohol	Total No.	No. Involving Alcohol	Total No.	No. Involving Alcohol
Murder - victim one year of age or older	1	0	0	0	0	0	0	0	1	0
Wounding with intent to do GBH Section 18	2	0	0	0	0	0	1	0	1	0
Malicious Wounding:- Wounding or Inflicting grievous bodily harm (without intent Section 20)	2	0	0	0	0	0	1	0	1	0
Assault occasioning actual bodily harm (Section 47)	26	2	6	1	3	0	10	0	7	1
Possess an offensive weapon	2	0	0	0	0	0	0	0	2	0
Kidnapping/Hijacking/False Imprisonment	1	0	0	0	1	0	0	0		0
Arson not endangering life	5	0	0	0	0	0	1	0	4	0
Threat or possession with intent to commit criminal damage/to destroy own property	2	0	0	0	0	0	2	0	0	0
Affray	1	0	0	0	0	0	1	0	0	0
Racially or religiously aggravated fear of violence - words or writing (Sec 4 POA )	1	0	0	0	0	0	1	0	0	0
Produce cannabis a class B controlled drug	1	0	0	0	0	0	0	0	1	0
Supply Class A drug	7	0	0	0	0	0	5	0	2	0
Possession Class A drug	1	0	0	0	0	0	1	0		0
Possess class B controlled drug - cannabis	4	0	0	0	0	0	2	0	2	0
Possession with intent to Supply Class A drug	1	0	0	0	0	0	1	0		0
Assault a constable in the execution of his / her duty	1	0	0	0	0	0	0	0	1	0
Common assault (S39) and assault without injury (Class 105A)	18	4	1	1	0	0	9	1	8	2
Fear or provocation of violence (S4 POA)	1	0	0	0	0	0		0	1	0
Harassment, alarm or distress (S5 POA)	2	2	0	0	0	0	1	1	1	1
Drunk and disorderly in a public place	4	4	1	1	0	0	0	0	3	3
Criminal damage to a dwelling - under £5000	15	2	4	1	0	0	5	0	6	1
Criminal damage to other building - under £5000	4	0	1	0	0	0	2	0	1	0
Criminal damage to a vehicle - under £5000	19	0	6	0	2	0	3	0	8	0

Criminal damage to other property - under £5000		3	0	0	0	2	0	1	0	0	0
Total Number	Percentage Involving Alcohol	124	11.29%	19	21.05%	8	0%	47	4.23%	50	16%

**Table 6. Count of Stats Classifications for 2012 also split into time zones**

Offence Classification	Total No.	No. Involving Alcohol	Time Period 1		Time Period 2		Time Period 3		Time Period 4		
			Total No.	No. Involving Alcohol	Total No.	No. Involving Alcohol	Total No.	No. Involving Alcohol	Total No.	No. Involving Alcohol	
Wounding with intent to do GBH Section 18	2	1	1	1	0	0	1	0	0	0	
Malicious Wounding:- Wounding or Inflicting grievous bodily harm (without intent Section 20)	1	0	1	0	0	0	0	0	0	0	
Assault occasioning actual bodily harm (Section 47)	23	2	3	1	3	0	9	0	8	1	
Possess an offensive weapon	1	0	1	0	0	0	0	0	0	0	
Arson endangering life	1	0	1	0	0	0	0	0	0	0	
Arson not endangering life	2	0	1	0	0	0	0	0	1	0	
Produce cannabis a class B controlled drug	1	0	1	0	0	0	0	0	0	0	
Possession Class A drug	3	0	1	0	0	0	0	0	2	0	
Possess class B controlled drug - cannabis	10	1	1	0	0	0	4	0	5	1	
Possess cannabis with intent to supply	1	0	0	0	0	0	0	0	1	0	
Assault a constable in the execution of his / her duty	1	0	1	0	0	0	0	0	0	0	
Common assault (S39) and assault without injury (Class 105A)	12	1	4	1	2	0	2	0	4	0	
Causing intentional harassment, alarm or distress (S4A POA)	1	0	1	0	0	0	0	0	0	0	
Harassment, alarm or distress (S5 POA)	1	0	0	0	0	0	1	0	0	0	
Vehicle interference/tampering - motor vehicle	1	0	0	0	0	0	1	0	0	0	
Drunk and disorderly in a public place	6	6	1	1	0	0	1	1	4	4	
Criminal damage to a dwelling - under £5000	13	2	5	0	0	0	3	0	5	2	
Criminal damage to other building - under £5000	1	0	0	0	1	0	0	0	0	0	
Criminal damage to a vehicle - under £5000	18	1	2	0	1	0	6	1	9	0	
Criminal damage to other property - under £5000	4	0	0	0	2	0	0	0	2	0	
Total Number	Percentage Involving Alcohol	103	13.59%	25	16%	0	0%	28	7.14%	41	19.51%

**Table 7. Count of Stats Classifications for 2013 also split into time zones**

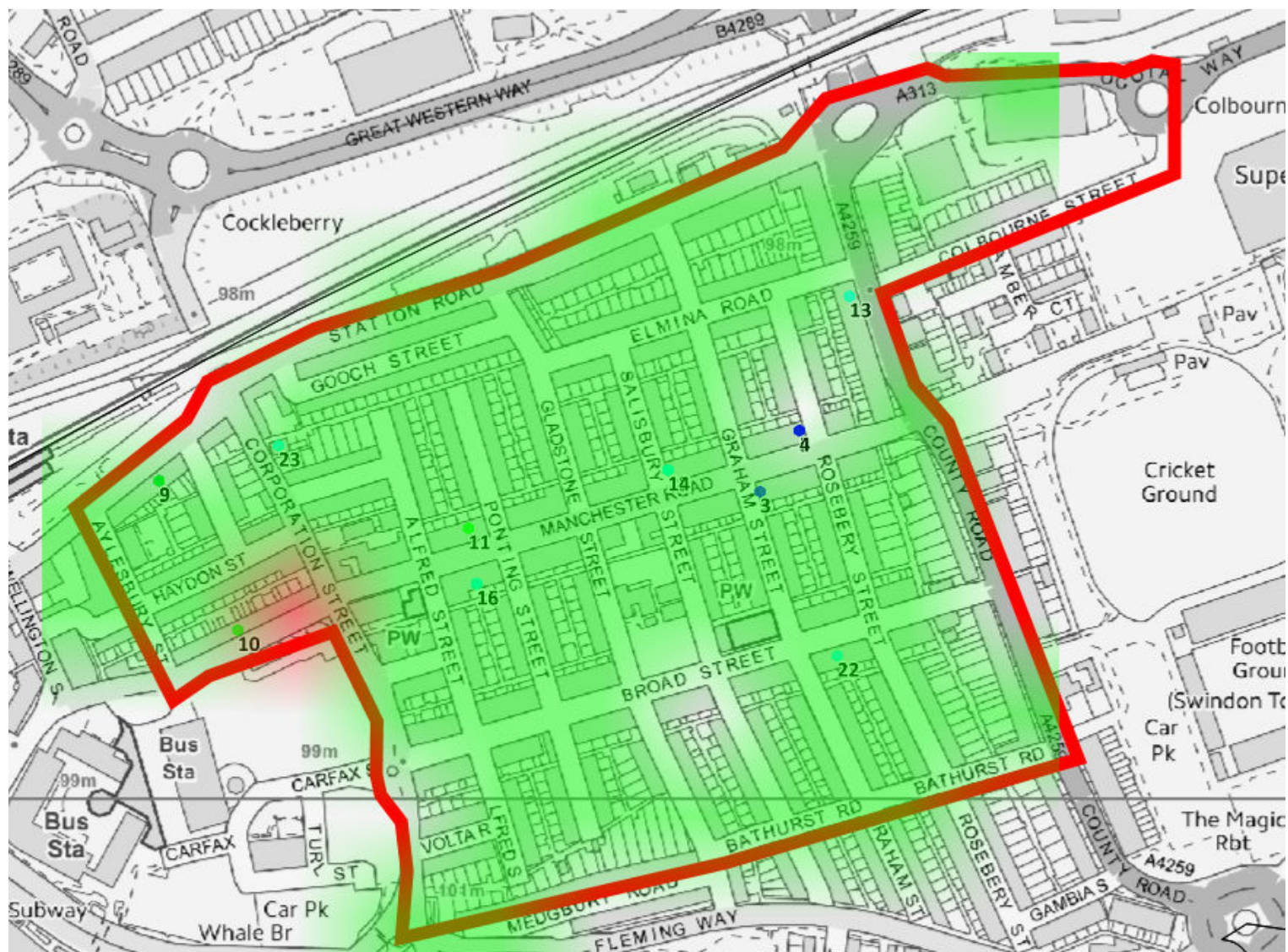
Offence Classification	Total No.	No. Involving Alcohol	Time Period 1		Time Period 2		Time Period 3		Time Period 4	
			Total No.	No. Involving Alcohol	Total No.	No. Involving Alcohol	Total No.	No. Involving Alcohol	Total No.	No. Involving Alcohol
Wounding with intent to do GBH Section 18	3	1	0	0	0	0	2	0	1	1
Assault occasioning actual bodily harm (Section 47)	33	7	8	1	2	2	8	2	15	2
Racially or religiously aggravated intentional harassment, alarm or distress (Sec 4a POA)	3	0	0	0	0	0	0	0	3	0
Racially or religiously aggravated common assault	1	0	0	0	0	0	0	0	1	0
Cruelty to and neglect of children	1	0	0	0	0	0	1	0	0	0
Robbery - Personal	1	1	1	1	0	0	0	0	0	0
Arson not endangering life	4	0	3	0	1	0	0	0	0	0
Supply Class A drug	7	0	0	0	1	0	6	0	0	0
Supply cannabis a class B controlled drug	2	0	1	0	1	0	0	0	0	0
Possession Class A drug	2	0	0	0	1	0	0	0	1	0
Possess class B controlled drug - cannabis	8	0	3	0	1	0	1	0	3	0
Possession with intent to Supply Class A drug	2	0	0	0	0	0	2	0	0	0
Assault a constable in the execution of his / her duty	2	1	0	0	0	0	1	1	1	0
Common assault (S39) and assault without injury (Class 105A)	22	2	3	0	6	0	3	0	10	2
Causing intentional harassment, alarm or distress (S4A POA)	1	0	1	0	0	0	0	0	0	0
Fear or provocation of violence (S4 POA)	3	0	0	0	1	0	0	0	2	0
Drunk and disorderly in a public place	3	2	1	1	0	0	0	0	2	1
Criminal damage to a dwelling - under £5000	6	1	0	0	2	0	0	0	4	1
Criminal damage to other building - under £5000	2	1	1	1	0	0	1	0	0	0
Criminal damage to a vehicle - under £5000	24	0	4	0	1	0	9	0	10	0
Criminal damage to other property - under £5000	14	2	3	1	4	0	1	0	6	1
Racially/religiously aggravated criminal damage - under £5000	1	0	1	0	0	0	0	0	0	0
Harassment (S2 Harassment Act 1997)	4	0	0	0	2	0	2	0	0	0

Total Number	Percentage Involving Alcohol	149	12.08%	30	16.66%	23	8.69%	37	8.1%	59	13.56%
--------------	------------------------------	-----	--------	----	--------	----	-------	----	------	----	--------

**Table 8. Count of Stats Classifications for 2014 also split into time zones**

Offence Classification	Total No.	No. Involving Alcohol	Time Period 1		Time Period 2		Time Period 3		Time Period 4		
			Total No.	No. Involving Alcohol	Total No.	No. Involving Alcohol	Total No.	No. Involving Alcohol	Total No.	No. Involving Alcohol	
Threats to kill	3	0	2	0	0	0	1	0	0	0	
Wounding with intent to do GBH Section 18	1	0	1	0	0	0	0	0	0	0	
Malicious Wounding:- Wounding or Inflicting grievous bodily harm (without intent Section 20)	1	0	0	0	1	0	0	0	0	0	
Assault occasioning actual bodily harm (Section 47)	44	11	14	5	5	1	9	1	16	4	
Racially or religiously aggravated intentional harassment, alarm or distress (Sec 4a POA)	1	0	0	0	0	0	1	0	0	0	
Attempt burglary dwelling	1	0	0	0	0	0	1	0	0	0	
Kidnapping/Hijacking/False Imprisonment	2	0	0	0	0	0	0	0	2	0	
Arson endangering life	1	0	1	0	0	0	0	0	0	0	
: Arson not endangering life	5	0	3	0	0	0	1	0	1	0	
Criminal damage to other building - over £5000	1	0	0	0	0	0	0	0	1	0	
Produce cannabis a class B controlled drug	1	0	0	0	0	0	1	0	0	0	
Supply Class A drug	3	0	1	0	0	0	2	0	0	0	
Possession Class A drug	2	0	0	0	0	0	1	0	1	0	
Possess class B controlled drug - cannabis	6	0	3	0	0	0	1	0	2	0	
Common assault (S39) and assault without injury (Class 105A)	32	6	3	0	6	1	15	2	8	3	
Drunk and disorderly in a public place	8	8	3	3	1	1	1	1	3	3	
Criminal damage to a dwelling - under £5000	12	1	5	1	2	0	1	0	4	0	
Criminal damage to other building - under £5000	3	0	0	0	0	0	2	0	1	0	
Criminal damage to a vehicle - under £5000	23	0	4	0	1	0	5	0	13	0	
Criminal damage to other property - under £5000	5	1	1	0	0	0	1	0	3	1	
Total Number	Percentage Involving Alcohol	155	17.42%	41	21.95%	16	18.75%	43	9.30%	55	20%

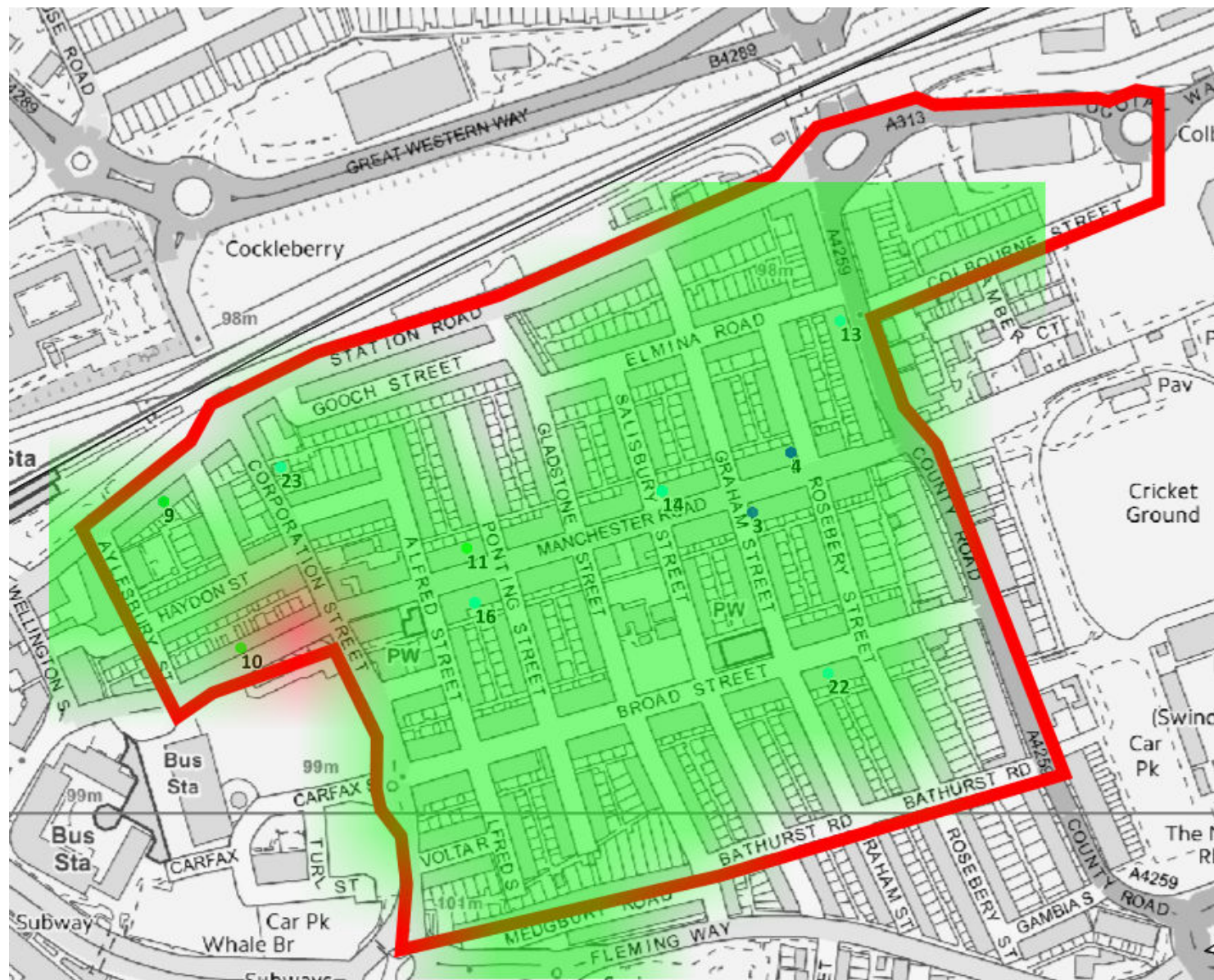
**Map 2. 2009 Hotspot Locations for incidents of ASB, Criminal Damage, Drugs and Violence against the Person**



Legend		
<span style="color: blue;">●</span> Pub, Club or Bar	<span style="color: green;">●</span> Takeaway	<span style="color: cyan;">●</span> Off licence
Hotspot colours		
1 – 14 Incidents	15 – 29 Incidents	30 + Incidents



**Map 3. 2010 Hotspot Locations for incidents of ASB, Criminal Damage, Drugs and Violence against the Person**



Legend		
<span style="color: blue;">●</span> Pub, Club or Bar	<span style="color: green;">●</span> Takeaway	<span style="color: cyan;">●</span> Off licence

**Map 3. 2010 Hotspot Locations for incidents of ASB, Criminal Damage, Drugs and Violence against the Person**

Hotspot colours		
1 – 11 Incidents	12– 23 Incidents	24 + Incidents

**Map 4. 2011 Hotspot Locations for incidents of ASB, Criminal Damage, Drugs and Violence against the Person**






Legend		
<span style="color: blue;">●</span> Pub, Club or Bar	<span style="color: green;">●</span> Takeaway	<span style="color: cyan;">●</span> Off licence
Hotspot colours		
1 – 9 Incidents	10 – 19 Incidents	20 + Incidents



**Map 5. 2012 Hotspot Locations for incidents of ASB, Criminal Damage, Drugs and Violence against the Person**

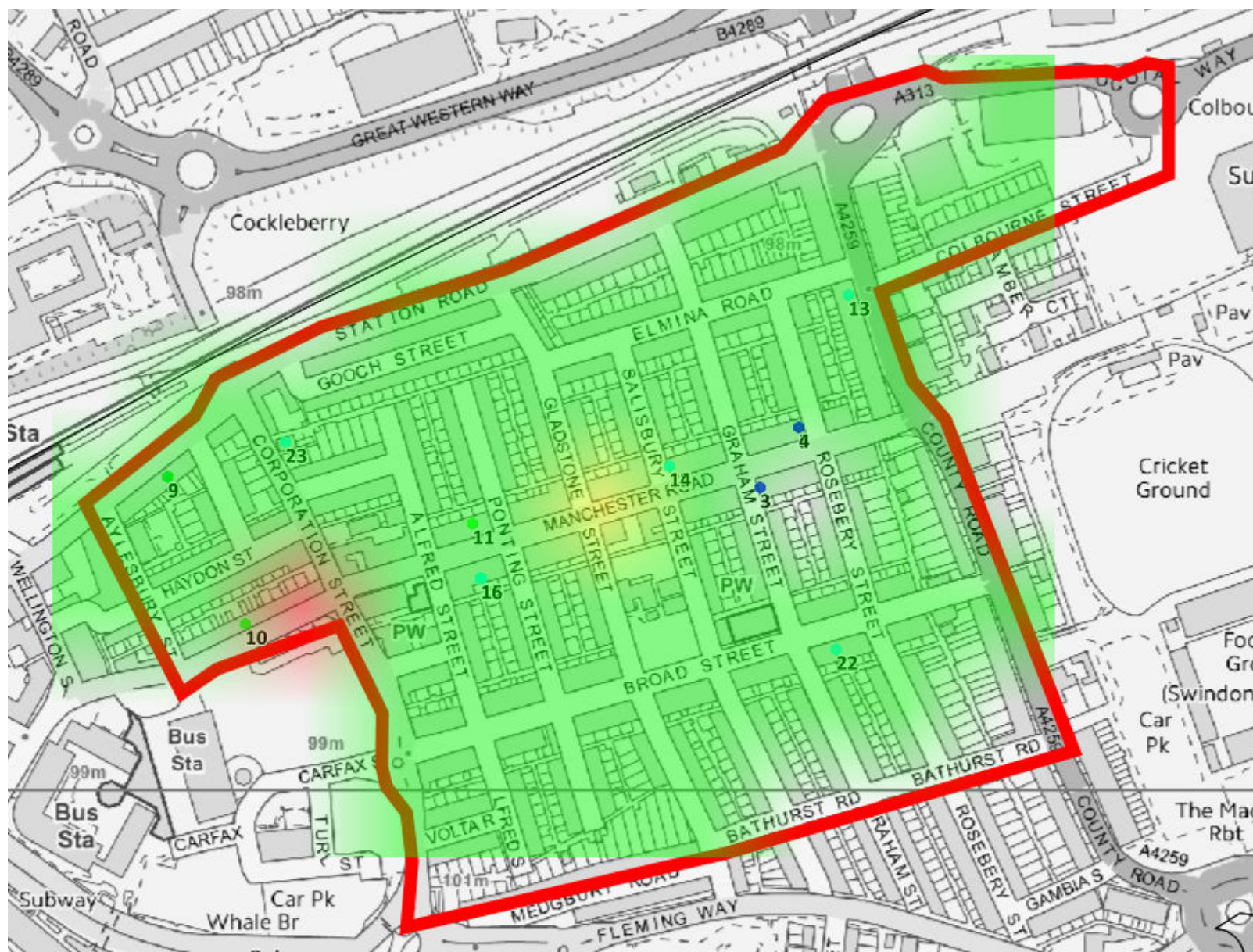


**Map 5. 2012 Hotspot Locations for incidents of ASB, Criminal Damage, Drugs and Violence against the Person**

Legend					
	Pub, Club or Bar		Takeaway		Off licence
Hotspot colours					
1 – 7 Incidents		8 – 14 Incidents		15 + Incidents	



**Map 6. 2013 Hotspot Locations for incidents of ASB, Criminal Damage, Drugs and Violence against the Person**



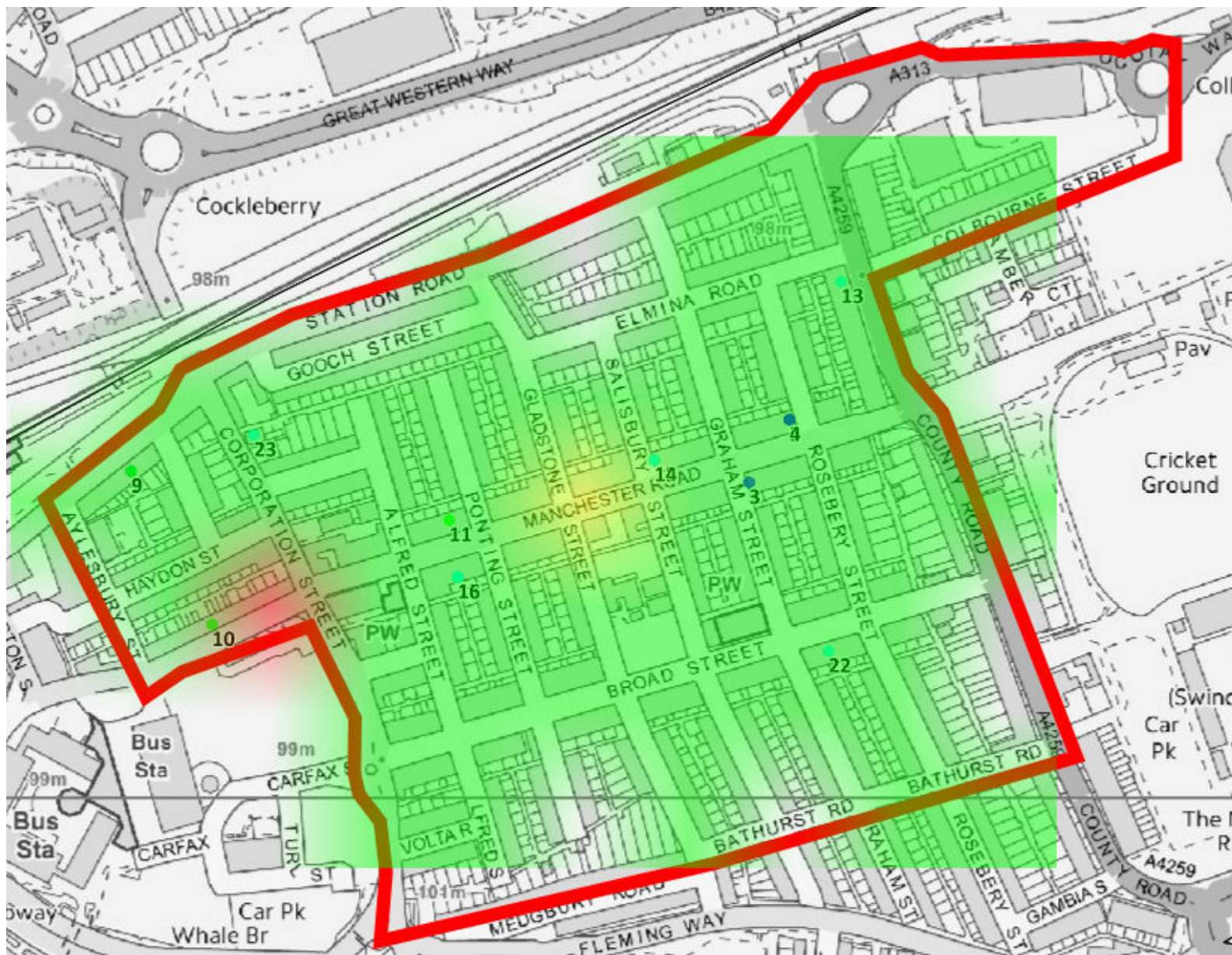
Legend					
	Pub, Club or Bar		Takeaway		Off licence

**Map 6. 2013 Hotspot Locations for incidents of ASB, Criminal Damage, Drugs and Violence against the Person**

Hotspot colours		
1 – 11 Incidents	12 – 22 Incidents	23 + Incidents



**Map 7. 2014 Hotspot Locations for incidents of ASB, Criminal Damage, Drugs and Violence against the Person**



Legend			
<span style="color: blue;">●</span>	Pub, Club or Bar	<span style="color: green;">●</span>	Takeaway
<span style="color: cyan;">●</span>	Off licence		



**Map 7. 2014 Hotspot Locations for incidents of ASB, Criminal Damage, Drugs and Violence against the Person**

Hotspot colours		
1 – 11 Incidents	12 – 22 Incidents	23 + Incidents

**Table 8. Top five streets with most occurrences of ASB, Criminal Damage, Drugs and Violence Against Person offences between 2009 - 2014**

Street Position	2009	2010	2011	2012	2013	2014
1	Manchester Road (70)	Manchester Road (69)	Manchester Road (59)	Manchester Road (49)	Manchester Road (72)	Manchester Road (72)
2	Broad Street (24)	Broad Street (22)	Broad Street (34)	Broad Street (23)	Broad Street (34)	County Road (23)
3	Graham Street (12)	Salisbury Street (13)	Rosebery Street (14)	County Road (14)	County Road (19)	Broad Street (22)
4	Brunswick House, Corporation Street / County Road (11)	Station Road / Haydon Street / Gladstone Street (10)	Gladstone Street (8)	Salisbury Street (11)	Rosebery Street (16)	Graham Street (15)
5	Station Road (9)	Corporation Street (9)	Graham Street / County Road / Haydon Street / Gooch Street (7)	Rosebery Street (10)	Station Road (12)	Ponting Street (13)

**Summary of the top streets with most occurrences.**

Table 8 above shows that the main street where the most occurrences for ASB, Criminal Damage, drugs and Violence offences is Manchester Road with the number of offences increasing from 49 in 2012 to 72 in 2014. This is a similar pattern in the tables 9-13 which looks at peak times, streets and days for the individual 4 offences. In relation to Violence against the Person there has been an increase in 2012 from 48 to 87 in 2014 with the peak time for offences being much earlier between 1500-1730 hours.

The common theme throughout all the tables is that Manchester Road is the prominent street where offences take place and this also relates to the location with the majority of off licences present.

**Table 9.**

<b>Occurrence Type:</b>	<b>ASB (Inc. Drunk &amp; Disorderly)</b>
-------------------------	--

<b>Year</b>	<b>Number of Occurrences</b>	<b>Top 3 Streets* (No. of Occurrences)</b>	<b>Peak Time</b>	<b>Peak Day of Week</b>	<b>Peak Month</b>	<b>Avg. Per Month</b>
2009	58	Manchester Road (24)	17:30:00 – 22:30:00	Sunday	October	5
		Broad Street (9)				
		Alfred Street (4)				
2010	74	Manchester Road (26)	14:30:00 - 22:30:00	Sunday and Wednesday	July	6
		Broad Street (13)				
		Gladstone Street (6)				
2011	56	Manchester Road (16)	15:00:00 – 23:00:00	Saturday	July	5
		Broad Street (11)				
		Haydon Street / Rosebery Street / Salisbury Street / Graham Street / Gooch Street (3)				
2012	66	Manchester Road (19)	No discernible peak	Thursday - Saturday	January / July	6
		Broad Street (12)				
		Rosebery Street / Salisbury Street / County Road (6)				
2013	61	Manchester Road / Broad Street (16)	16:00:00 – 22:00:00	Monday and Wednesday	May	5
		Rosebery Street (6)				
		County Road / Graham Street (4)				
2014	72	Manchester Road (27)	23:00:00 – 00:30:00	Sunday	September	6
		Ponting Street (10)				
		Broad Street (8)				

\*Streets where only 1 occurrence has been reported have not been included in the Top 5

**Table 10.**

Occurrence Type:		Violence Against the Person (VAP)				
Year	Number of Occurrences	Top 3 Streets* (No. of Occurrences)	Peak Time	Peak Day of Week	Peak Month	Avg. Per Month
2009	77	Manchester Road (32)	No discernible peak time	Friday and Sunday	February / July	6
		Broad Street (8)				
		Brunswick House, Corporation Street (7)				
2010	67	Manchester Road (30)	13:00:00	Friday	October	6
		Broad Street (8)	–			
		Ponting Street / Corporation Street / Graham Street / Gladstone Street (4)	20:00:00			
2011	68	Manchester Road (29)	15:30:00	Sunday	April	6
		Broad Street (15)	–			
		Gladstone Street (6)	21:30:00			
2012	48	Manchester Road (22)	19:30:00 – 21:30:00	Friday	January	4
		Salisbury Street / Broad Street / County Road (4)				
		Rosebery Street (3)				
2013	81	Manchester Road (31)	17:30:00	Thursday, Saturday, Sunday	November	7
		County Road (12)	–			
		Broad Street (7)	23:00:00			
2014	87	Manchester Road (34)	15:00:00	No discernible peak day	July	7
		County Road (13)	–			
		Rosebery Street / Broad Street (5)	17:30:00			

\*Streets where only 1 occurrence has been reported have not been included in the Top 5

**Table 11.**

<b>Occurrence Type:</b>	<b>Criminal Damage</b>
-------------------------	------------------------

<b>Year</b>	<b>Number of Occurrences</b>	<b>Top 3 Streets* (No. of Occurrences)</b>	<b>Peak Time</b>	<b>Peak Day of Week</b>	<b>Peak Month</b>	<b>Avg. Per Month</b>
2009	62	Manchester Road (13)	22:00:00 – 06:00:00	Saturday PM – Sunday AM	January	5
		Broad Street / Elmina Road (6)				
		Station Road / Gladstone Street / Graham Street (5)				
2010	46	Manchester Road (11)	23:30:00 – 03:30:00	Sunday, Tuesday and Wednesday	April / November	4
		Salisbury Street (9)				
		Rosebery Street (4)				
2011	49	Manchester Road (7)	21:00:00 – 05:30:00	Sunday	October / November	7
		Rosebery Street (5)				
		Broad Street / Graham Street (4)				
2012	40	Ponting Street (6)	22:30:00 – 06:00:00	Saturday	April / May	3
		Manchester Road (5)				
		Graham Street / Broad Street / County Road (4)				
2013	52	Manchester Road (14)	22:30:00 – 05:30:00	Sunday and Monday	September	4
		Station Road / Broad Street (6)				
		Rosebery Street (4)				
2014	52	Broad Street (8)	23:00:00 – 06:00:00	Friday PM – Saturday AM	November	5
		Manchester Road (7)				
		Graham Street (6)				

\*Streets where only 1 occurrence has been reported have not been included in the Top 5

**Table 12.**

Occurrence Type:		Drugs				
Year	Number of Occurrences	Top 3 Streets* (No. of Occurrences)	Peak Time	Peak Day of Week	Peak Month	Avg. Per Month
2009	11	Haydon Street (3)	10:00:00 – 11:00:00 and 20:30:00 – 21:30:00	No discernible peak day	February / May / December	1
		-				
		-				
2010	19	Rosebery Street (4)	No discernible peak time	Thursday	March	2
		Colbourne Street (3)				
		Haydon Street / Manchester Road / Armstrong Street / Aylesbury Street (2)				
2011	23	Manchester Road (7)	16:00:00 – 20:30:00	Tuesday	April	2
		Broad Street (4)				
		Rosebery Street (3)				
2012	20	Manchester Road / Corporation Street / Broad Street (3)	21:00:00 – 23:30:00	Saturday	August	2
		Elmina Road / Gladstone Street (2)				
		-				
2013	25	Manchester Road (11)	15:00:00 – 16:30:00	No discernible peak day	April / August / October	2
		Broad Street (5)				
		Ponting Street (2)				
2014	15	Manchester Road (4)	No discernible peak time	Wednesday	March	2
		Station Road (3)				
		County Road / Gladstone Street (2)				

\*Streets where only 1 occurrence has been reported have not been included in the Top 5

**Table 13.**

Occurrence Type:		Drunk & Disorderly				
Year	Number of Occurrences	Top 3 Streets* (No. of Occurrences)	Peak Time	Peak Day of Week	Peak Month	Avg. Per Month
2009	5	Manchester Road (2)	18:00:00	No discernible peak day	April	1
		-	-			
		-	00:00:00			
2010	20	Manchester Road (10)	13:00:00	Sunday	November	2
		Broad Street (5)	-			
		-	18:30:00			
2011	4	Manchester Road (2)	22:00:00	Saturday	January / February / March / July	1
		-	-			
		-	23:30:00			
2012	8	Manchester Road (7)	22:00:00	No discernible peak day	July / August	1
		-	-			
		-	23:00:00			
2013	9	Manchester Road (4)	00:00:00	Tuesday	February / May / September	2
		Broad Street (2)	-			
		-	01:00:00			
2014	10	Manchester Road / Elmina Road (3)	01:30:00	Sunday	October	2
		-	-			
		-	04:00:00			

\*Streets where only 1 occurrence has been reported have not been included in the Top 5

APPENDIX 1	
No.	Premises Name
1	The Queens Tap, 74 Station Road, SN1 1DG
2	Great Western Hotel, 73 Station Road, SN1 1DH
3	Tap and Barrel, 115 Manchester Road, SN1 2AJ
4	Portuguesa, 64 Manchester Road, SN1 2AQ
5	Little Vegas, 66 Manchester Road, SN1 2AQ
6	County Ground Hotel, 115 County Road, SN1 2EB
7	Giraffe, Ocotal Way, SN1 2EH
8	Le Rendevous, 36-39 Haydon Street, SN1 2EB
9	J&J Fishbar, 47 Station Road, SN1 1DH
10	Ming Dynasty, 175 Manchester Road, SN1 1TU
11	Pizza King, 25 Manchester Road, SN1 2AB
12	Swindon Kebab House, 35 Manchester Road, SN1 2AG
13	AAA Stores , 30 County Road, SN1 2EW
14	Premier Stores, 50 Manchester Road, SN1 2AG
15	LJ Food n Wine, 42 Manchester Road, SN1 2AG
16	Istanbul Market, 123 Manchester Road, SN1 2AF
17	EFES , 131 Manchester Road, SN1 2 AF
18	Kubis Polski Sklep, 126 Manchester Road, SN1 2AF
19	Abbys Store, 147 Manchester Road, SN1 2AF
20	European off licence, 142 Manchester Road, SN1 2AF
21	9 o clock shop, 54 Manchester Road, SN1 2AG
22	ACP Food and Wine, 93 Broad Street, SN1 2DU
23	Vegland, 7 Corporation Street, SN1 1DS
24	Texaco, Fleming Way, SN1 2NG
25	Aldi, Drove Road, SN1 3AD
26	Tesco, Ocotal Way, SN1 2EH
27	B&M Bargains, Unit 2 , SN1 2EL



## **Appendix 2.**

### **Nature of licensed premises operating at any particular time in the Broadgreen Cumulative impact Zone**

#### **On licence premises**

Tap and Barrel	115 Manchester Road	SN1 2AJ
Portuguesa	64 Manchester Road	SN1 2AQ
Little Vegas	66 Manchester Road	SN1 2AQ
County Ground Hotel	115 County Road	SN1 2EB

#### **Restaurants with on licence**

Le Rendezvous	36-39 Haydon Street	Sn1 2EB
---------------	---------------------	---------

#### **Late night Refreshments**

Ming Dynasty	175 Manchester Road	SN1 1TU
Pizza King	25 Manchester Road	SN1 2AB
Swindon Kebab House	35 Manchester Road	SN1 2AG

#### **Off Licence**

AAA Stores	30 County Road	SN1 2EW
Premier Stores	50 Manchester Road	SN1 2AG
LJ Food n Wine	42 Manchester Road	SN1 2AG
Istanbul Market	123 Manchester Road	SN1 2AF
EFES	131 Manchester Road	SN1 2 AF
Kubis Polski Sklep	126 Manchester Road	SN1 2AF
Abbys Store	147 Manchester Road	SN1 2AF
European off licence	142 Manchester Road	SN1 2AF
9 o clock shop	54 Manchester Road	SN1 2AG
ACP Food and Wine	93 Broad Street	SN1 2 DU
Vegland	7 Corporation Street	SN1 1DS

