

Cumulative Impact Policy Police Summary for The Town Centre and Old Town Area.

Swindon Town Centre has for many years been the main night time economy area for Swindon and is predominantly two main streets of licensed premises (Fleet St; Bridge St). The premises in this area are mainly vertical drinking establishments that aim to sell high volumes of alcohol at low prices.

Old Town has seen a rise in custom over the last 3 years and is now the busier of the 2 night time economy areas. To accommodate this change many of the Old Town licensed premises have adapted to become vertical drinking establishments at evenings and weekends and increasing their hours into the early hours of the morning which has also seen levels of alcohol related crime and disorder rise in this area.

The on licence premises in these two areas are surrounded by late night refreshment premises which exacerbate incidents in the early hours of the morning. Crowds gather together from the various premises within the locality which leads to incidents of disorder and anti-social behaviour. Regularly the weight of numbers often makes it impossible for police to robustly deal with individuals who in other circumstances would face arrest.

The two areas are linked by Victoria road and Regent Street which sees a volume of foot traffic throughout the evening and weekends and is often the scene of incidents and crimes.

Wiltshire Police have produced evidence (attached) to show that the concentration of alcohol led late night venues results in a high number of assaults and other related crime and disorder including public nuisance and risks to public safety.

Despite there being some reduction in incidents of crime and disorder between 2009 - 2014 Wiltshire Police believe this is due to the level of policing of the Night Time Economy and licensed premises that have been undertaken in the last couple of years.

Police officers policing the night time economy have been making use of the dispersal powers to deal with drunk individuals involved in disorder and the use of these are shown in the form of the s.27 direction to leave notices issued which have been recently replaced by s.35 dispersal powers to remove a person from an area for up to 48 hours. In the period of September 2012 – September 2014 an average of 30 s.27 direction to leave notices each month were issued within the NTE area.

The main focus of the policy for the area of the Town Centre and Old Town should be alcohol led establishments, and premises that keep customers in the area in the early hours of the morning. Limits could be placed on licensed bars, nightclubs and late night refreshment premises, with a particular focus on those that are open between the hours of 2100-0600hours.

The area that police recommend should be covered by the cumulative impact policy is indicated at page 5 Map 1 of the statistics. This area is also used to describe the Night Time Economy areas for the dispersal orders given to individuals, and also for

bail conditions that require a person to stay out of the area when they have committed alcohol related offences in the town. The s.35 and bail map for the NTE is provided at Appendix 2 page 40. It would seem appropriate to mirror the areas that are already familiar to individuals and agencies, and cover the streets that are already affected by crime and anti social behaviour.

The area borders the following streets:

Corporation Street

Station Road

Milton Road,

Cromby Street

Prospect Hill

Avenue Road

Newport Street

Marlborough Road/Cricklade Street

Belgrave Street

Wells Street

Spring Gardens

Wiltshire Police are not looking to prevent the regeneration of these areas and are looking forward to the introduction of more diverse and family focussed businesses that are already being seen around the area of Regent Circus.

We believe the introduction of a cumulative impact policy will

1. Assist in controlling what is occurring in these areas now. (current licensed premises requesting extensions of hours)
2. Protect the area from becoming worse in the future. (restricting applications for similar types of venue)

Cumulative Impact Areas have proved successful in other towns; an enquiry made with Thames Valley Police, where Cumulative Impact Areas have been introduced showed a positive response:

“..... We actually have a number of Cumulative Impact policies across the Force area, including Oxford (which has two zones), Reading, and Aylesbury. The common theme in each area is a persistent reduction in crime since the policies have been in place and although there will have been many other initiatives and efforts that have contributed to that reduction...”

Oxford – “We have seen a decrease in violent crime during the NTE period since its introduction, but also there has been a noticeable change in the physicality of the area. George Street once featured in the Daily Mail labelled as ‘vomit alley’ and one

of the club strips now features more high-end restaurants and is a more pleasant place to walk down at night.”

Aylesbury – “What we have found is that many places would like to go for extra hours but because the policy is in place they are advised by whoever is representing them not to go for it. Both Amersham and Chesham have a policy. I can confirm that we have seen reductions in all areas during the NTE hours.”

Cumulative Impact Policy - Town Centre and Old Town (DS12, DT15, DT18)

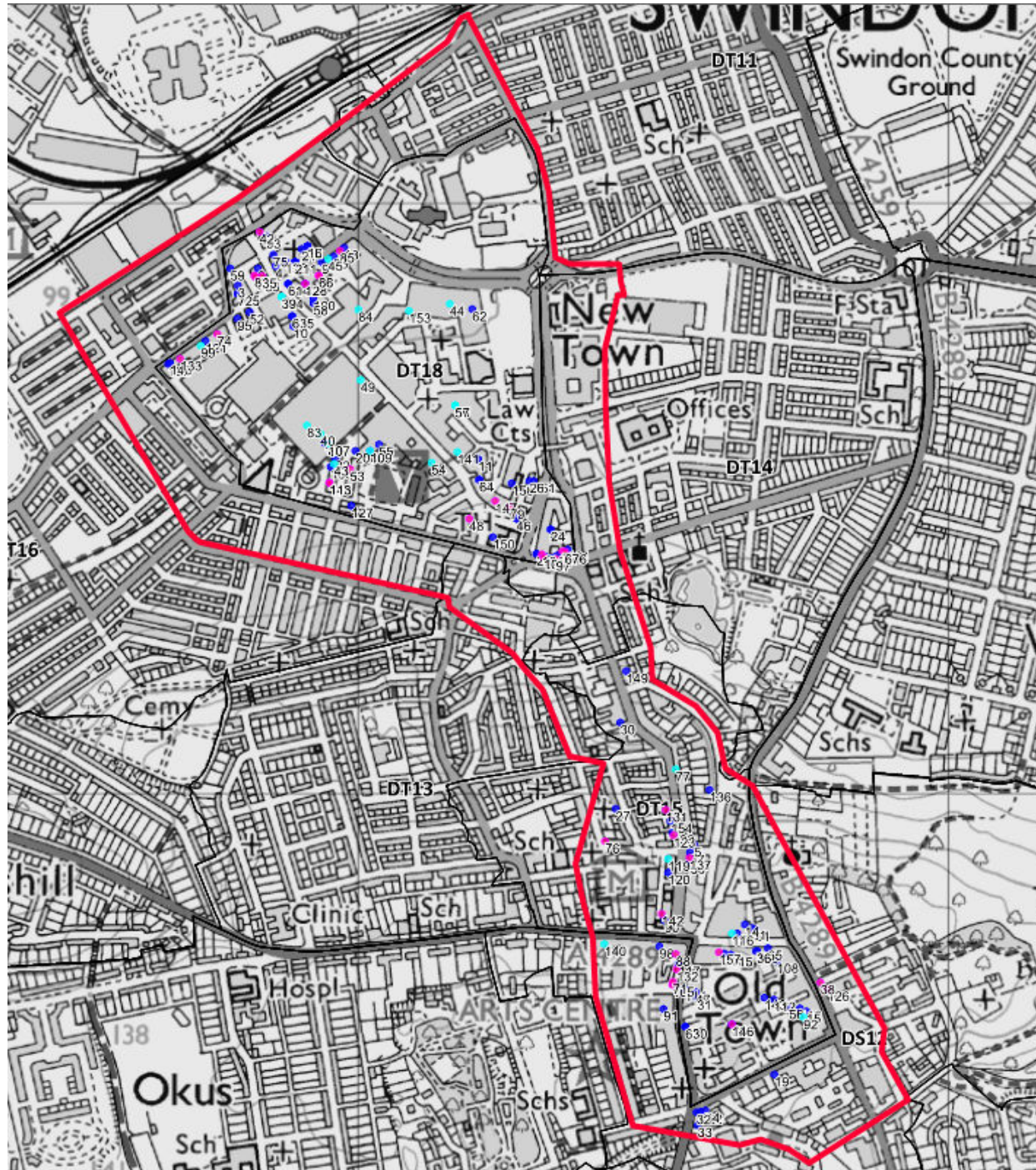
Methodology

Figures have been obtained regarding offences between 01/01/2009 and 31/12/2014 which relate to either ASB, Drug, Criminal Damage or Violence for the police beat codes DT15, DT18, DS12 (Town Centre). These figures are to support the application for a Cumulative Impact Policy (see Map 1 below).

This data was cleaned to include only occurrences that happened during Night Time Economy hours (between 21:00 Thursday until 06:00 Monday), removing any duplicates in the data and deleted incidents that were under the no crime reason heading: ""Recorded in Error", "No offence Committed", "Part of a crime already recorded", "Crime committed outside force area". The data was then further filtered to include only those incidents that occurring within the proposed Cumulative Impact Policy area.

The statistics **DO** include Crime Related Incidents.

Map 1. Proposed Cumulative Impact Policy Area



Legend		
●	Pub, Club or Bar	●
●	Takeaway	●
	Off licence	

Note. Please see Appendix 1 for list of all premises above

GWH ASSAULT DATA

The table below highlights the percentage of assault reports passed to the police and the number of assault reports seen by GWH A&E between 01/01/2011 – 31/12/2014. The figures below have been filtered to include only incidents during the NTE time period however the figures are for the entirety of Swindon. If an incident time has not been recorded by GWH these incidents have been removed from the data therefore these figures are likely to be below those actually seen by GWH during the NTE period.

Chart 1. Percentage share of assaults recorded by GWH across Swindon between 01/01/2011 – 01/01/2014 based on the data in Table 1.

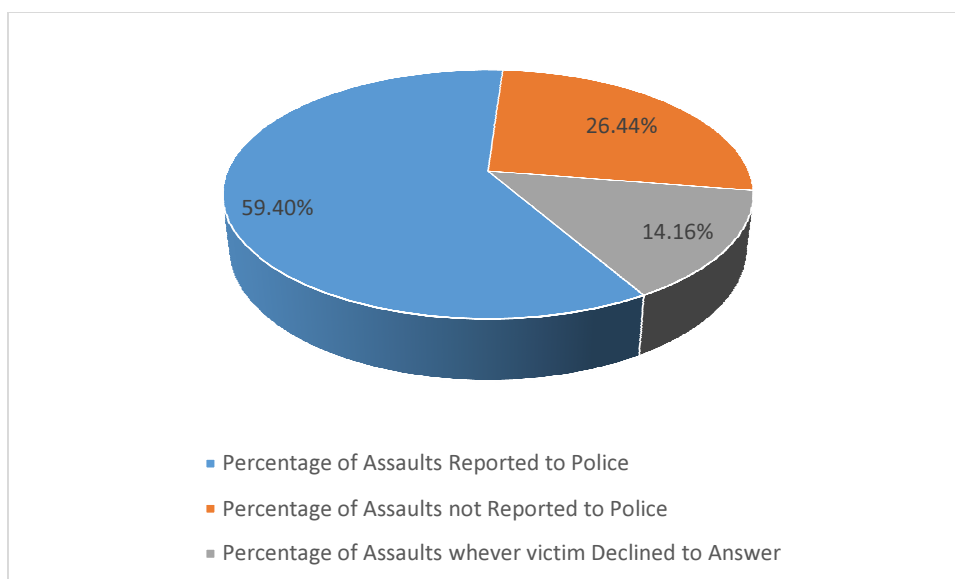


Table 1. Breakdown of Assaults seen by GWH and reported to police

Year	No. Assaults Reported to Police	No. Assaults not Reported to Police	No. Declined to Answer	Total No. of Assaults recorded by GWH
2011	170	54	34	260
2012	132	60	25	217
2013	125	56	25	206
2014	110	69	44	223
TOTAL:	537	239	128	904

Chart 2. Percentage share of assaults recorded by GWH from Licenced Premises between 01/01/2011 – 01/01/2014 based on the data in Table 2.

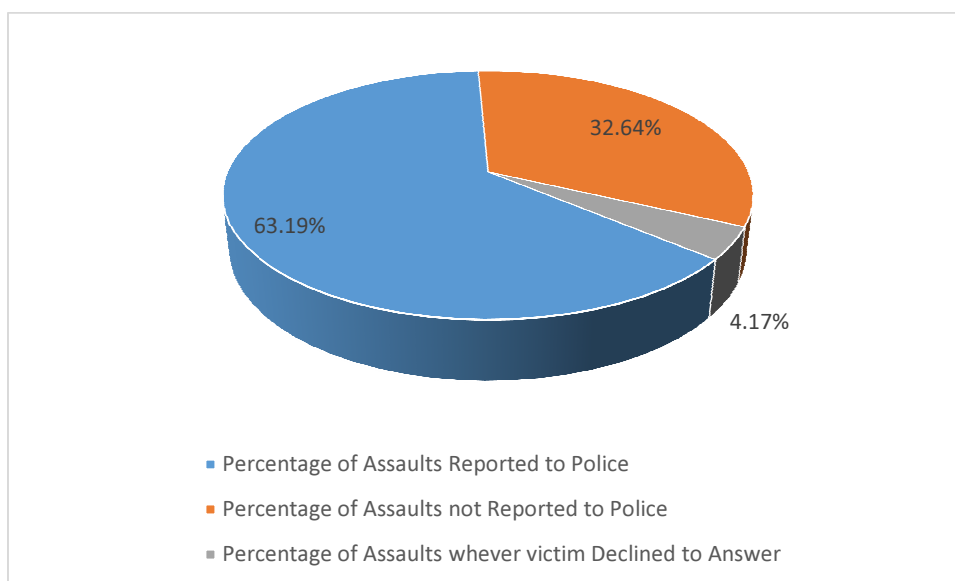
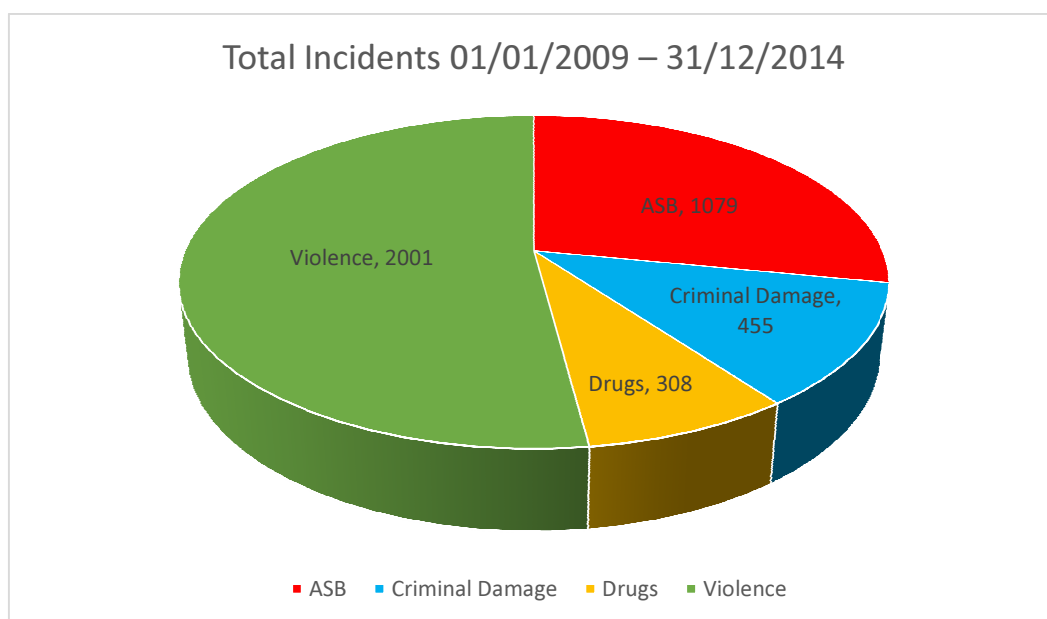


Table 2. Breakdown of Assaults seen by GWH from Licenced Premises and reported to police

Report by GWH as from Licenced Premises				
Year	No. Assaults Reported to Police	No. Assaults not Reported to Police	No. Declined to Answer	Total No. of Assaults recorded by GWH
2011	23	10	1	34
2012	29	10	1	40
2013	19	14	0	33
2014	20	13	4	37
TOTAL:	91	47	6	144

As can be seen from the pie charts above there is a disparity between assault data reported to GWH and assault data reported to the police. By extension it can be safely inferred that all NTE incidents are under reported to the police. Therefore it should be noted that all the figures contained within the remainder of this report are likely to be less than the actual figures.

Chart 3. Pie Graph Representing the number of ASB, Criminal Damage, Drug and Violence Against the Person occurrences within the proposed Cumulative Impact Policy Area during NTE hours



Occurrence	Total Incidents 01/01/2009 – 31/12/2014
ASB	1056
Criminal Damage	405
Drugs	300
Violence	1972
NTE Offences Total:	3733

Please note for the purposes of the above table ASB includes Drunk and Disorderly

Table 3. Overview of Statistics for ASB, Criminal Damage, Drug and Violence against the Person Stats Classes for 5 years including the percentage reported as involving alcohol

Year	Total No. Stats Classes recorded	% involving alcohol	Time Period 1 (21:00:00 – 23:59:59)		Time Period 2 (00:00:00 – 02:59:59)		Time Period 3 (03:00:00 – 05:59:59)	
			Total No.	No. Involving Alcohol	Total No.	No. Involving Alcohol	Total No.	No. Involving Alcohol
2009	555	34.41%	134	27.61%	298	39.6%	123	29.27%
2010	549	49.54%	116	31.03%	326	57.06%	107	46.73%
2011	491	52.75%	66	43.94%	323	53.87%	102	54.90%
2012	529	44.80%	103	36.89%	317	48.58%	109	41.28%
2013	517	52.42%	92	38.04%	285	57.89%	140	50.71%
2014	441	47.85%	110	42.72%	232	48.28%	99	52.52%

Table 4. Count of Stats Classifications for 2009 also split into time zones

Offence Classification	Total No.	No. Involving Alcohol	Time Period 1		Time Period 2		Time Period 3	
			Total No.	No. Involving Alcohol	Total No.	No. Involving Alcohol	Total No.	No. Involving Alcohol
Wounding with intent to do GBH Section 18	9	3	1	1	7	1	1	1
Attempt Wounding with intent to do GBH Section 18	2	0	0	0	1	0	1	0
Malicious Wounding:- Wounding or Inflicting grievous bodily harm (without intent Section 20)	15	4	3	1	8	3	4	0
Assault occasioning actual bodily harm (Section 47)	182	74	27	11	109	48	46	15
Possess an offensive weapon	3	1	1	0	2	1	0	0
Having an article with a blade or point in a public place	2	0	0	0	2	0	0	0
DO NOT USE - Racially or religiously aggravated assault/actual bodily harm (Section 47)	3	2	1	0	2	2	0	0
DO NOT USE - Racially or religiously aggravated common assault	2	0	1	0	1	0	0	0
DO NOT USE - Racially or religiously aggravated intentional harassment, alarm or distress (Sec 4A POA)	3	1	2	1	1	0	0	0
Arson not endangering life	1	0	1	0	0	0	0	0
Threat or possession with intent to commit criminal damage/to destroy own property	1	0	0	0	0	0	1	0
Violent disorder	1	1	1	1	0	0	0	0
Affray	6	3	1	1	4	1	1	1
Possession Class A drug	27	0	15	0	9	0	3	0
Possess class B controlled drug - cannabis	21	2	11	1	8	1	2	0
Possession Class B drug	2	0	2	0	0	0	0	0
Possession Cannabis Class C drug (ONLY use if offence Pre 26/01/09)	1	0	1	0	0	0	0	0
Possession Class C drug (NOT Cannabis)	2	1	0	0	2	1	0	0
Possession with intent to Supply Class A drug	2	0	1	0	1	0	0	0
Permitting premises to be used for Class C drug offences	1	0	1	0	0	0	0	0
Assault a constable in the execution of his / her duty	10	7	2	2	7	5	1	0
Common assault (S39) and assault without injury (Class 105A)	68	23	12	2	43	16	13	5
Causing intentional harassment, alarm or distress (S4A POA)	1	1	1	1	0	0	0	0
Fear or provocation of violence (S4 POA)	11	5	4	2	4	3	3	0

Harassment, alarm or distress (S5 POA)	78	40	10	5	50	27	18	8
DO NOT USE - Racially or religiously aggravated harassment, alarm or distress (S5 POA)	5	3	0	0	3	2	2	1
Vehicle interference/tampering - motor vehicle	1	0	1	0	0	0	0	0
Drunk and disorderly in a public place	1	1	0	0	1	1	0	0
Criminal damage to a dwelling - under £5000	12	3	5	1	4	1	3	1
Criminal damage to other building - under £5000	36	9	10	4	10	3	16	2
Criminal damage to a vehicle - under £5000	26	4	13	2	9	1	4	1
Criminal damage to other property - under £5000	19	3	6	1	9	1	4	1
Harassment (S2 Harassment Act 1997)	1	0	0	0	1	0	0	0
Total Number	555	34.41%	134	27.61%	298	39.6%	123	29.27%
Percentage Involving Alcohol								

Table 5. Count of Stats Classifications for 2010 also split into time zones

Offence Classification	Total No.	No. Involving Alcohol	Time Period 1		Time Period 2		Time Period 3	
			Total No.	No. Involving Alcohol	Total No.	No. Involving Alcohol	Total No.	No. Involving Alcohol
Wounding with intent to do GBH Section 18	13	6	0	0	11	6	2	0
Attempt Wounding with intent to do GBH Section 18	7	5	3	2	2	2	2	1
Malicious Wounding:- Wounding or Inflicting grievous bodily harm (without intent Section 20)	6	4	1	0	5	4	0	0
008/06/OF61102: Assault occasioning actual bodily harm (Section 47)	197	101	29	14	124	68	44	19
Possess an offensive weapon	4	2	1	1	3	1	0	0
Having an article with a blade or point in a public place	3	0	3	0	0	0	0	0
DO NOT USE - Racially or religiously aggravated intentional harassment, alarm or distress (Sec 4A POA)	1	0	0	0	1	0	0	0
DO NOT USE - Racially or religiously aggravated putting people in fear of violence (Sec 4 Harassment)	1	0	0	0	0	0	1	0
Racially or religiously aggravated intentional harassment, alarm or distress (Sec 4a POA)	3	1	1	0	2	1	0	0
Racially or religiously aggravated assault occasioning actual bodily harm (Sec 47)	2	2	0	0	2	2	0	0
Robbery - Personal	2	0	0	0	2	0	0	0
Arson not endangering life	1	0	1	0	0	0	0	0
Affray	2	1	0	0	1	1	1	0
Racially or religiously aggravated fear of violence - words or writing (Sec 4 POA)	1	1	0	0	0	0	1	1
Possession of firearm offences (Class 10B)	1	0	1	0	0	0	0	0
Supply cannabis a class B controlled drug	1	0	1	0	0	0	0	0
Possession Class A drug	17	3	5	0	10	3	2	0
Possess class B controlled drug - cannabis	16	1	9	0	6	1	1	0
Possession Class B drug	1	0	0	0	1	0	0	0
Possession Class C drug (NOT Cannabis)	2	0	1	0	1	0	0	0
Possession with intent to Supply Class A drug	1	0	0	0	0	0	1	0
Assault a constable in the execution of his / her duty	9	5	2	1	5	4	2	0
Common assault (S39) and assault without injury (Class 105A)	70	39	15	4	37	25	18	10

Causing intentional harassment, alarm or distress (S4A POA)	3	1	3	1	0	0	0	0		
Fear or provocation of violence (S4 POA)	9	7	1	0	5	4	3	3		
Harassment, alarm or distress (S5 POA)	50	29	10	7	34	19	6	3		
Racially or religiously aggravated harassment, alarm or distress (Sec 5 POA)	3	1	0	0	3	1	0	0		
Drunk and disorderly in a public place	46	46	5	5	35	35	6	6		
Criminal damage to a dwelling - under £5000	12	1	6	1	5	0	1	0		
Criminal damage to other building - under £5000	29	5	6	0	14	3	9	2		
Criminal damage to a vehicle - under £5000	20	4	11	0	4	0	5	4		
Criminal damage to other property - under £5000	16	7	1	0	13	6	2	1		
Total Number	Percentage Involving Alcohol		549	49.54%	116	31.03%	326	57.06%	107	46.73%

Table 6. Count of Stats Classifications for 2011 also split into time zones

Offence Classification	Total No.	No. Involving Alcohol	Time Period 1		Time Period 2		Time Period 3	
			Total No.	No. Involving Alcohol	Total No.	No. Involving Alcohol	Total No.	No. Involving Alcohol
Murder - victim one year of age or older	1	0	0	0	1	0	0	0
Wounding with intent to do GBH Section 18	5	1	1	0	3	0	1	1
Malicious Wounding:- Wounding or Inflicting grievous bodily harm (without intent Section 20)	15	7	0	0	8	4	7	3
Assault occasioning actual bodily harm (Section 47)	167	70	20	4	111	48	36	18
Possess an offensive weapon	2	1	0	0	1	1	1	0
Having an article with a blade or point in a public place	1	0	0	0	1	0	0	0
Racially or religiously aggravated intentional harassment, alarm or distress (Sec 4a POA)	1	0	0	0	1	0	0	0
Racially or religiously aggravated common assault	1	0	0	0	1	0	0	0
Sexual assault on a female aged 13 or over (S3, SOA 2003)	1	0	1	0		0	0	0
Burglary in a building other than a dwelling	1	0	0	0	1	0	0	0
Robbery - Personal	3	1	2	1	0	0	1	0
Theft from automatic machine or meter	1	0	0	0	0	0	1	0
Theft other	1	0	0	0	1	0	0	0
Affray	6	4	0	0	6	4	0	0
Possession Class A drug	14	2	2	1	11	1	1	0
Possess class B controlled drug - cannabis	18	2	3	0	12	1	3	1
Possession Class B drug	5	0	1	0	4	0	0	0
Possession Class C drug (NOT Cannabis)	1	0	0	0	1	0	0	0
Assault a constable in the execution of his / her duty	4	3	0	0	4	3	0	0
Common assault (S39) and assault without injury (Class 105A)	54	32	10	5	35	23	9	4
Causing intentional harassment, alarm or distress (S4A POA)	1	1	0	0	1	1	0	0
Fear or provocation of violence (S4 POA)	10	7	1	1	6	4	3	2
Harassment, alarm or distress (S5 POA)	19	9	1	0	11	5	7	4
Racially or religiously aggravated harassment, alarm or distress (Sec 5 POA)	1	1	0	0	0	0	1	1
Drunk and disorderly in a public place	102	102	15	15	68	68	19	19

Criminal damage to other building - under £5000	27	8	5	1	14	4	8	3
Criminal damage to a vehicle - under £5000	15	5	2		11	5	2	0
Criminal damage to other property - under £5000	12	3	2	1	10	2	0	0
Racially/religiously aggravated criminal damage to a vehicle - value under £5000	1	0	0	0	0	0	1	0
Harassment (S2 Harassment Act 1997)	1	0	0	0	0	0	1	0
Total Number	491	52.75%	66	43.94%	323	53.87%	102	54.90%
Percentage Involving Alcohol								

Table 7. Count of Stats Classifications for 2012 also split into time zones

Offence Classification	Total No.	No. Involving Alcohol	Time Period 1		Time Period 2		Time Period 3	
			Total No.	No. Involving Alcohol	Total No.	No. Involving Alcohol	Total No.	No. Involving Alcohol
Wounding with intent to do GBH Section 18	7	5	2	1	5	4	0	0
Malicious Wounding:- Wounding or Inflicting grievous bodily harm (without intent Section 20)	8	2	0	0	5	2	3	0
Assault occasioning actual bodily harm (Section 47)	168	52	15	8	105	31	48	13
Possess an offensive weapon	2	1	1	0	1	1	0	0
Racially or religiously aggravated intentional harassment, alarm or distress (Sec 4a POA)	3	1	0	0	2	0	1	1
Racially or religiously aggravated common assault	1	0	1	0	0	0	0	0
Racially or religiously aggravated assault occasioning actual bodily harm (Sec 47)	1	0	1	0	0	0	0	0
Arson not endangering life	1	0	0	0	0	0	1	0
Criminal damage to a vehicle endangering life	1	0	0	0	0	0	1	0
Affray	3	1	0	0	1	0	2	1
Possession Class A drug	20	1	9	0	10	1	1	0
Possess class B controlled drug - cannabis	33	1	19	0	13	1	1	0
Possession Class B drug	9	1	3	0	6	1	0	0
Possession with intent to Supply Class A drug	2	0	1	0	1	0	0	0
Assault a constable in the execution of his / her duty	9	7	3	3	6	4	0	0
Common assault (S39) and assault without injury (Class 105A)	57	20	10	2	40	16	7	2
Causing intentional harassment, alarm or distress (S4A POA)	2	0	0	0	1	0	1	0
Fear or provocation of violence (S4 POA)	7	2	0	0	5	1	2	1
Harassment, alarm or distress (S5 POA)	11	7	2	1	8	6	1	0
Racially or religiously aggravated harassment, alarm or distress (Sec 5 POA)	1	1	0	0	1	1	0	0
Drunk and disorderly in a public place	128	122	22	20	83	79	23	23
Criminal damage to a dwelling - under £5000	4	0	1	0	2	0	1	0
Criminal damage to other building - under £5000	20	3	5	1	7	1	8	1
Criminal damage to a vehicle - under £5000	19	6	5	1	8	3	6	2
Criminal damage to other property - under £5000	10	4	2	1	6	2	2	1

Racially/religiously aggravated criminal damage - under £5000		1	0	1	0	0	0	0	0
Harassment (S2 Harassment Act 1997)		1	0	0	0	1	0	0	0
Total Number	Percentage Involving Alcohol	529	44.80%	103	36.89%	317	48.58%	109	41.28%

Table 8. Count of Stats Classifications for 2013 also split into time zones

Offence Classification	Total No.	No. Involving Alcohol	Time Period 1		Time Period 2		Time Period 3	
			Total No.	No. Involving Alcohol	Total No.	No. Involving Alcohol	Total No.	No. Involving Alcohol
Wounding with intent to do GBH Section 18	4	2	1	0	2	1	1	1
Malicious Wounding:- Wounding or Inflicting grievous bodily harm (without intent Section 20)	12	5	3	1	7	3	2	1
Assault occasioning actual bodily harm (Section 47)	163	82	17	8	90	48	56	26
Possess an offensive weapon	2	0	0	0	2	0	0	0
Breach of anti-social behaviour order (ONLY to be used for offences recorded on or after 1st April 2005)	1	1	1	1	0	0	0	0
Racially or religiously aggravated intentional harassment, alarm or distress (Sec 4a POA)	4	0	0	0	3	0	1	0
Racially or religiously aggravated common assault	1	0	0	0	0	0	1	0
Racially or religiously aggravated assault occasioning actual bodily harm (Sec 47)	1	1	0	0	1	1	0	0
Robbery - Personal	2	0	2	0	0	0	0	0
Arson not endangering life	2	0	0	0	0	0	2	0
Possession Class A drug	23	3	9	0	13	3	1	0
Possess class B controlled drug - cannabis	22	5	10	1	9	4	3	0
Possession Class B drug	4	0	0	0	3	0	1	0
Possession Class C drug (NOT Cannabis)	2	0	0	0	2	0	0	0
Possession with intent to Supply Class A drug	1	0	0	0	1	0	0	0
Assault a constable in the execution of his / her duty	4	3	3	2	1	1	0	0
Common assault (S39) and assault without injury (Class 105A)	59	22	7	2	35	14	17	6
Fear or provocation of violence (S4 POA)	5	2	2	1	1	0	2	1
Harassment, alarm or distress (S5 POA)	16	6	1	0	9	4	6	2
Racially or religiously aggravated harassment, alarm or distress (Sec 5 POA)	4	2	0	0	3	1	1	1
Drunk and disorderly in a public place	133	130	17	17	82	81	34	32
Criminal damage to a dwelling - under £5000	1	0	0	0	1	0	0	0
Criminal damage to other building - under £5000	22	2	11	1	9	1	2	0
Criminal damage to a vehicle - under £5000	17	2	4	1	5	1	8	0

Criminal damage to other property - under £5000		12	3	4	0	6	2	2	1
Total Number	Percentage Involving Alcohol	517	52.42%	92	38.04%	285	57.89%	140	50.71%

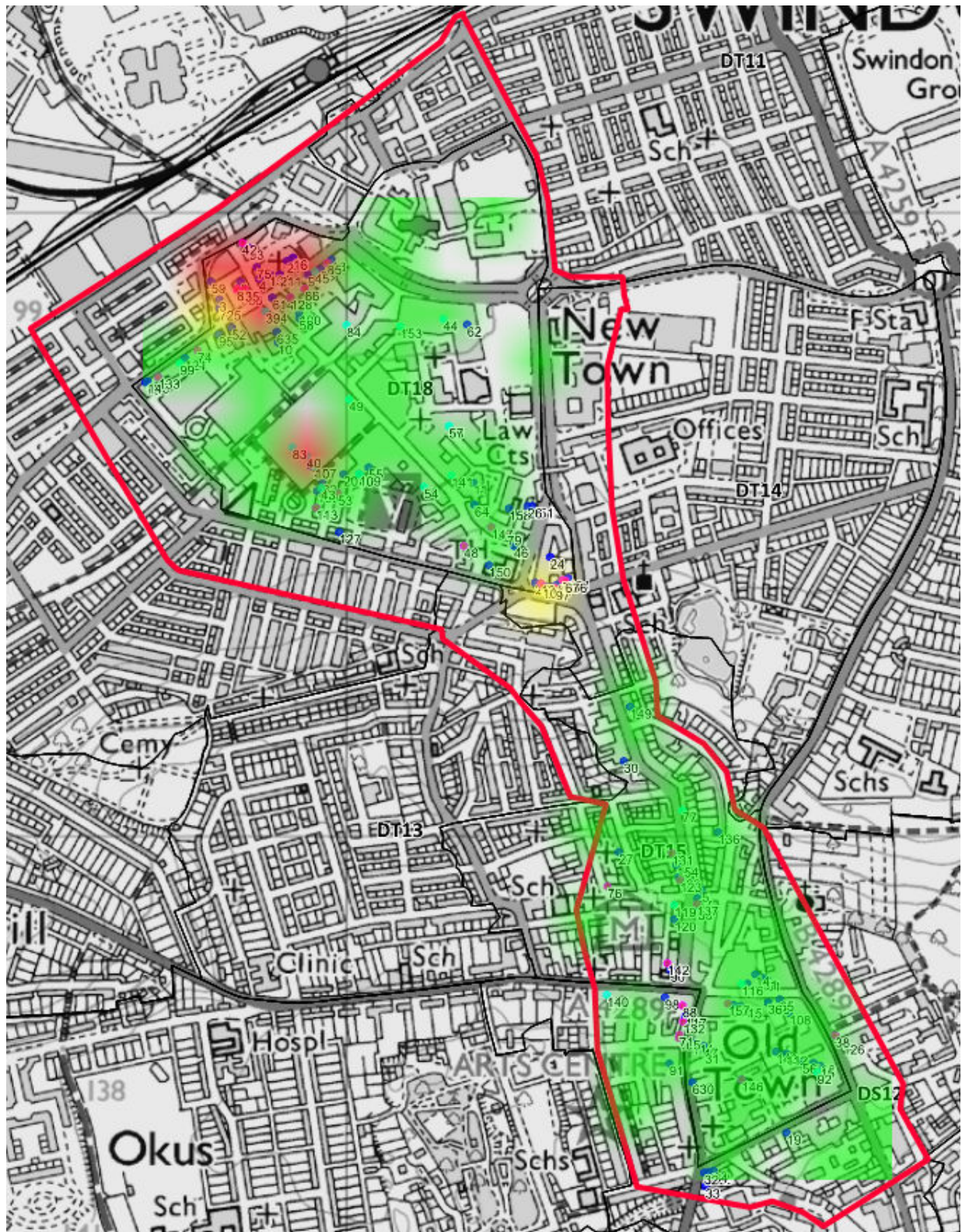
Table 9. Count of Stats Classifications for 2014 also split into time zones

Offence Classification	Total No.	No. Involving Alcohol	Time Period 1		Time Period 2		Time Period 3			
			Total No.	No. Involving Alcohol	Total No.	No. Involving Alcohol	Total No.	No. Involving Alcohol		
Threats to kill	1	0	1	0	0	0	0	0		
Wounding with intent to do GBH Section 18	2	1	1	0	0	0	1	1		
Malicious Wounding:- Wounding or Inflicting grievous bodily harm (without intent Section 20)	12	5	0	0	5	1	7	4		
Assault occasioning actual bodily harm (Section 47)	155	67	33	15	84	36	38	16		
Breach of anti-social behaviour order (ONLY to be used for offences recorded on or after 1st April 2005)	1	1	1	1	0	0	0	0		
Racially or religiously aggravated common assault	1	0	0	0	0	0	1	0		
Racially or religiously aggravated assault occasioning actual bodily harm (Sec 47)	1	1	0	0	1	1	0	0		
Produce cannabis a class B controlled drug	1	0	1	0	0	0	0	0		
Possession Class A drug	23	4	8	1	14	3	1	0		
Possess class B controlled drug - cannabis	18	2	10	0	8	2	0	0		
Possession Class B drug	1	0	1	0	0	0	0	0		
Possession with intent to Supply Class A drug	1	0	1	0	0	0	0	0		
Assault a constable in the execution of his / her duty	12	9	4	4	5	4	3	1		
Common assault (S39) and assault without injury (Class 105A)	67	26	17	7	37	15	13	4		
Assault designated / accredited person - Police Reform Act 2002	1	1	0	0	1	1	0	0		
Fear or provocation of violence (S4 POA)	1	1	0	0	1	1	0	0		
Harassment, alarm or distress (S5 POA)	3	1	0	0	1	0	2	1		
Drunk and disorderly in a public place	81	78	18	17	40	39	23	22		
Criminal damage to a dwelling - under £5000	3	0	1	0	2	0	0	0		
Criminal damage to other building - under £5000	29	7	5	0	20	6	4	1		
Criminal damage to a vehicle - under £5000	13	5	4	1	4	2	5	2		
Criminal damage to other property - under £5000	14	2	4	1	9	1	1	0		
Total Number	Percentage Involving Alcohol		441	47.85%	110	42.72%	232	48.28%	99	52.52%

Summary of Stats Classifications for 2009 - 2014 also split into time zones

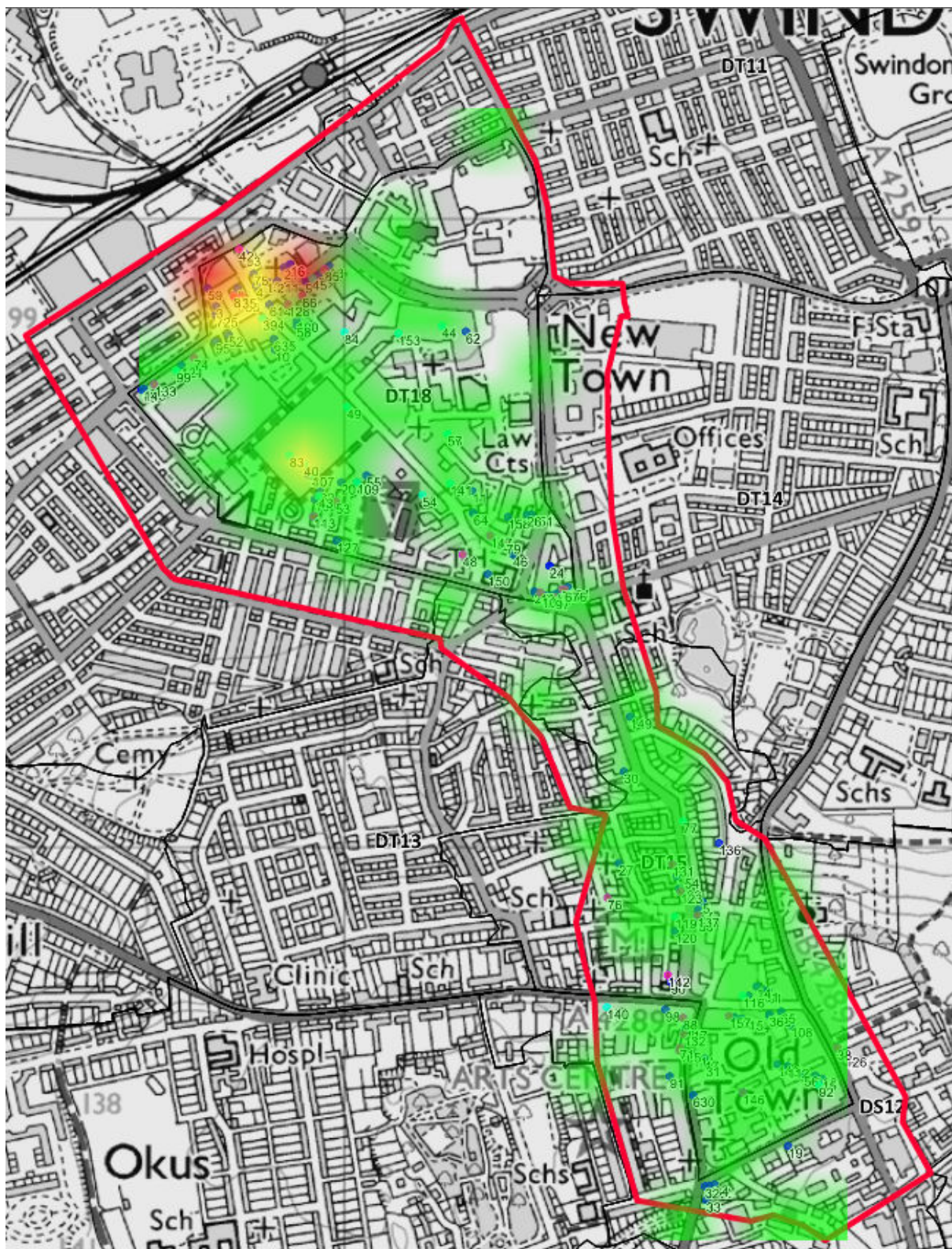
Tables 3-9 show the number of offences that occur within the night time economy hours of 2100-0600 Thursday – Sunday and indicated the percentage of the offences that involve alcohol. Throughout the years the time period 2 (00.00-02.59) has a higher percentage of crimes being reported which relates to the closing times of the majority of on licensed premises in the area. However the highest number of offences that occur involving alcohol increases in time period 3 (0300-05.59) where people have consumed alcohol into the early hours of the morning. The highest number of crime types are assault occasioning actual bodily harm and common assaults and this is a theme that runs throughout the years. By limiting further late night licensed premises we will be able to prevent further alcohol related crime and disorder from occurring and reduce potential victims of crime.




Map 2. 2009 Hotspot Locations for incidents of ASB, Criminal Damage, Drugs and Violence against the Person during NTE hours



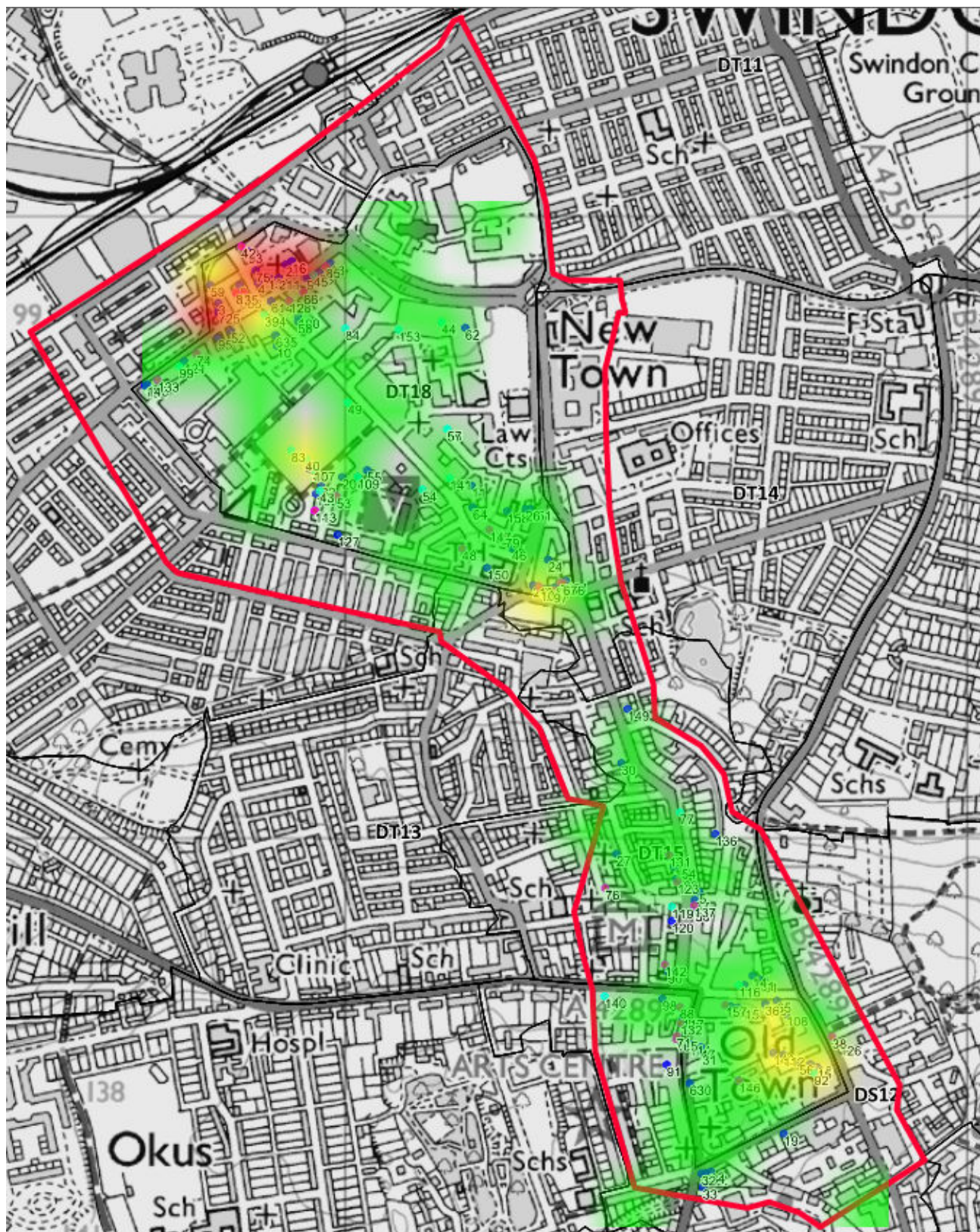
Legend		
● Pub, Club or Bar	● Takeaway	● Off licence
Hotspot colours		
1 – 24 Incidents	25 – 48 Incidents	49 + Incidents

Map 3. 2010 Hotspot Locations for incidents of ASB, Criminal Damage, Drugs and Violence against the Person during NTE hours



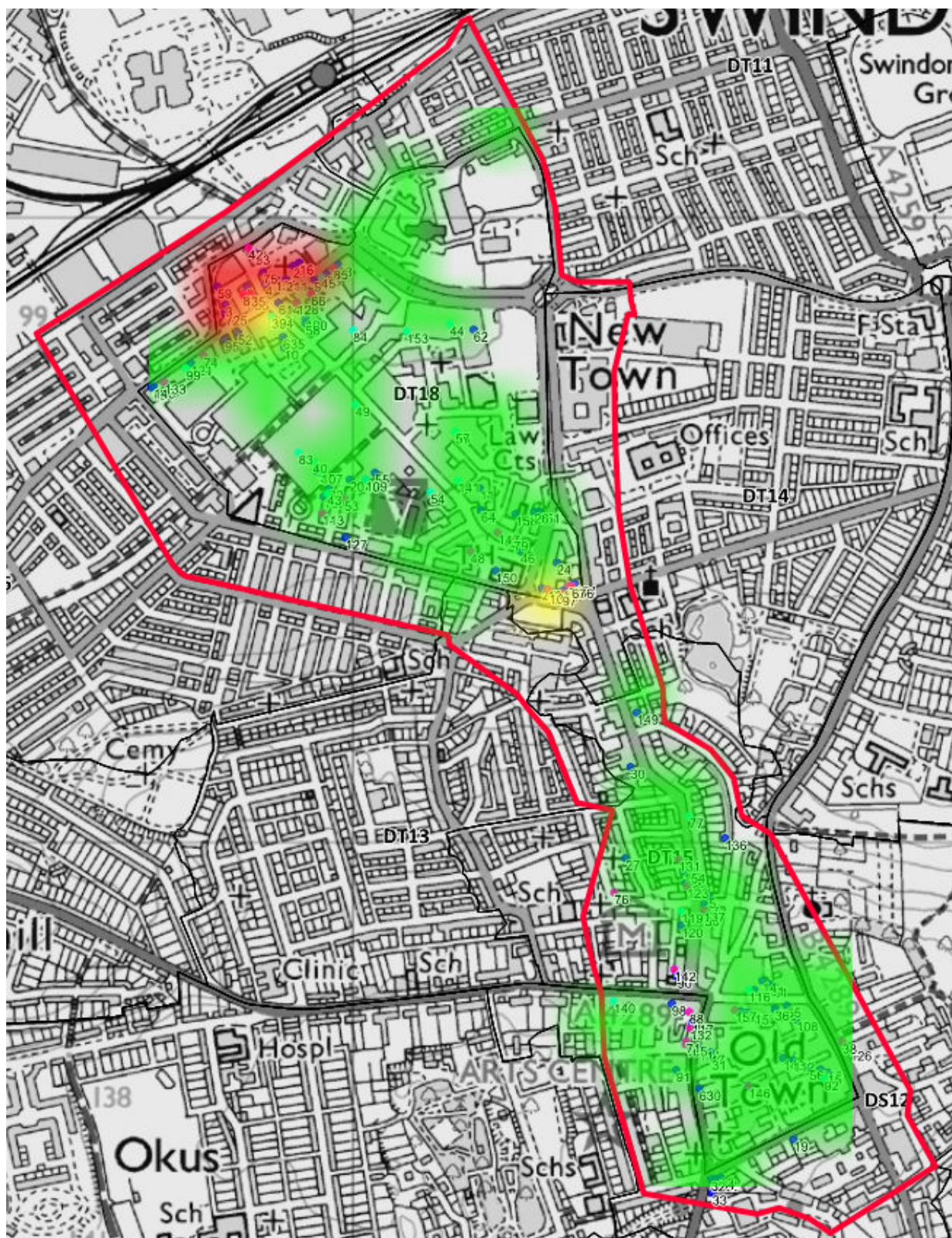
Legend			
	Pub, Club or Bar		Takeaway
	Off licence		
Hotspot colours			
1 – 29 Incidents		30 – 59 Incidents	
60 + Incidents			




Map 4. 2011 Hotspot Locations for incidents of ASB, Criminal Damage, Drugs and Violence against the Person during NTE hours



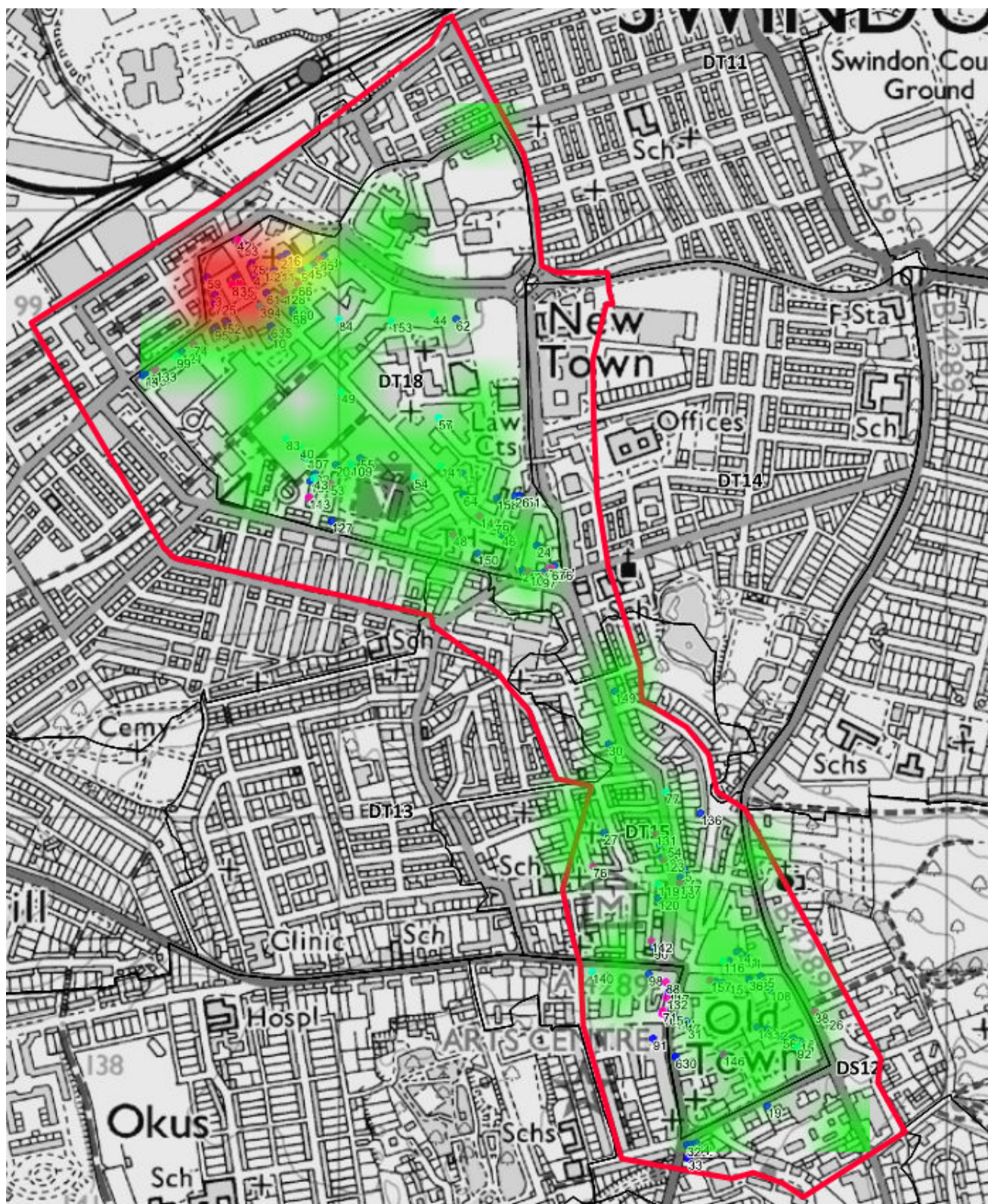
Legend		
● Pub, Club or Bar	● Takeaway	● Off licence
Hotspot colours		
1 – 21 Incidents	22 – 42 Incidents	43 + Incidents

Map 5. 2012 Hotspot Locations for incidents of ASB, Criminal Damage, Drugs and Violence against the Person during NTE hours

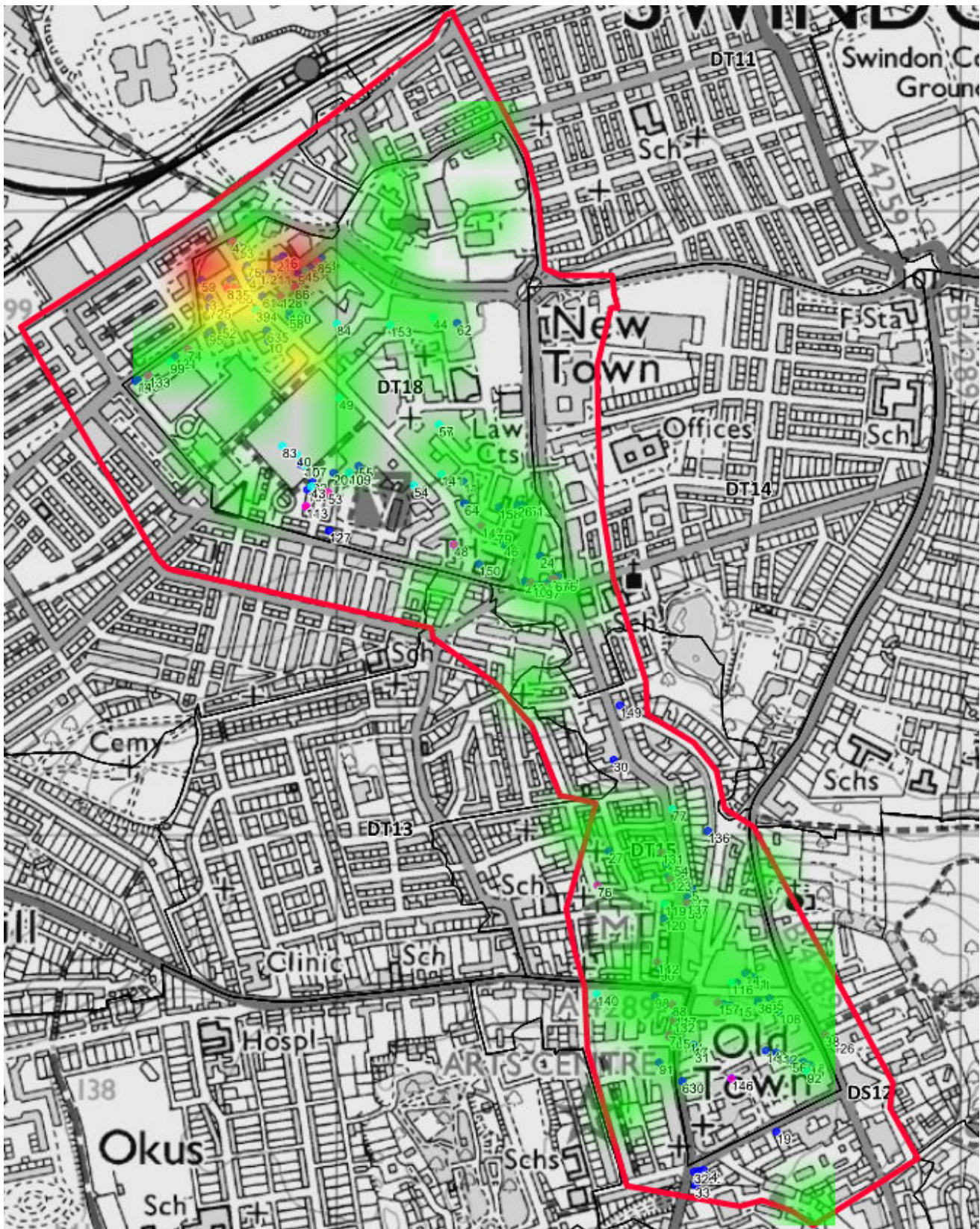


Legend				
	Pub, Club or Bar		Takeaway	 Off licence
Hotspot colours				
1 – 27 Incidents		28 – 54 Incidents		55 + Incidents

Map 6. 2013 Hotspot Locations for incidents of ASB, Criminal Damage, Drugs and Violence against the Person during NTE hours



Legend		
● Pub, Club or Bar	● Takeaway	● Off licence
Hotspot colours		
1 – 25 Incidents	26 – 50 Incidents	51 + Incidents



Legend		
● Pub, Club or Bar	● Takeaway	● Off licence
Hotspot colours		
1 – 26 Incidents	27 – 53 Incidents	53 + Incidents

Table 10. Top five streets with most occurrences of ASB, Criminal Damage, Drugs and Violence Against Person offences during NTE hours between 2009 - 2014

Street Position	2009	2010	2011	2012	2013	2014
1	Fleet Street (176)	Fleet Street (238)	Fleet Street (157)	Fleet Street (223)	FLEET STREET (185)	FLEET STREET (175)
2	Havelock Square (80)	Havelock Square (55)	Victoria Road (62)	John Street (55)	BRIDGE STREET (79)	BRIDGE STREET (72)
3	Bridge Street (75)	Bridge Street (50)	Wood Street (53)	Victoria Road (54)	WOOD STREET (49)	WOOD STREET (62)
4	Victoria Road (53)	Victoria Road (41)	John Street (46)	Bridge Street (46)	VICTORIA ROAD (44)	VICTORIA ROAD (43)
5	Regent Street (33)	High Street (38)	Bridge Street (42)	Wood Street (43)	JOHN STREET (27)	JOHN STREET (33)

Summary of Hotspot Locations for incidents of ASB, Criminal Damage, Drugs and Violence against the Person during NTE hours

Maps 2-7 illustrate the hotspot locations for offences in the NTE and demonstrate that the most crimes occur in the areas that licensed premises are in close proximity of each other. This is also shown in Table 10 where the top 5 streets are all locations with a number of licensed premises positioned.

The tables below further demonstrate crimes occurring in close proximity of licensed premises and that offences occur throughout the NTE however most occur after midnight and well into the early hours of the morning. By 2014 the peak times of offences has become wider and also extended into the early hours of the morning.

Table 11.

Occurrence Type:		ASB (including D&D)					
Year	Number of Occurrences	Top Beat	Top 5 Streets* (No. of Occurrences)	Peak Time	Peak Day	Peak Month	Avg. Per Month
2009	115	DT18 (96)	Fleet Street (38) Bridge Street (18) Victoria Road (7) Havelock Square/John Street (5) Henry Street/Regent Street (4)	01:00:00 – 03:00:00	Friday PM – Saturday AM	August (17)	10
2010	182	DT18 (154)	Fleet Street (85) Bridge Street (16) Havelock Square (14) John Street (10) Wood Street (6)	00:30:00 – 03:30:00	Saturday PM – Sunday AM	August (25)	15
2011	172	DT18 (126)	Fleet Street (51) Wood Street (23) John Street (19) Bridge Street (16) Victoria Road (12)	0:30:00 – 03:00:00	Saturday PM – Sunday AM	December (22)	14
2012	204	DT18 (159)	Fleet Street (86) Bridge Street (21) John Street (16) Victoria Road/Wood Street (12) Godwin Court (8)	01:00:00 – 03:00:00	Saturday PM – Sunday AM	December (30)	17
2013	217	DT18 (163)	Fleet Street (69) Bridge Street (34) Wood Street (22) Havelock Square (11) John Street/Regent Street (10)	00:30:00 – 03:00:00	Friday PM – Saturday AM	February (25)	18
2014	164	DT18 (128)	Fleet Street (70) Bridge Street (26) Wood Street (18) John Street (8) Victoria Road / Regent Circus (5)	23:30:00 – 03:00:00	Saturday PM – Sunday AM	May (25)	14

*Streets where only 1 occurrence has been reported have not been included in the Top 5

Table 12.

Occurrence Type:		Violence Against Person (VAP)					
Year	Number of Occurrences	Top Beat	Top 5 Streets* (No. of Occurrences)	Peak Time	Peak Day	Peak Month	Avg Per Month
2009	401	DT18 (327)	Fleet Street (101) Havelock Square (53) Bridge Street (49) Victoria Road (33) Regent Street (23)	01:00:00 – 03:00:00	Saturday PM – Sunday AM	December	33
2010	386	DT18 (281)	Fleet Street (132) Havelock Square (31) Bridge Street/High Street (28) Victoria Road (24) Godwin Court / Regent Street (18)	01:00:00 – 03:00:00	Saturday PM – Sunday AM	May	32
2011	319	DT18 (224)	Fleet Street (85) Victoria Road (44) Havelock Square (29) Wood Street (23) High Street (22)	00:00:00 – 03:30:00	Saturday PM – Sunday AM	December	27
2012	306	DT18 (215)	Fleet Street (101) Victoria Road (36) John Street (30) Godwin Court/High Street/Wood Street (19) Bridge Street (15)	00:30:00 – 03:00:00	Saturday PM – Sunday AM	December	26
2013	295	DT18 (229)	Fleet Street (95) Bridge Street (37) Victoria Road (30) John Street (16)	00:00:00 – 04:00:00	Saturday PM – Sunday AM	October	25

			Wood Street (15)				
2014	265	DT18 (203)	Fleet Street (81) Wood Street (33) Bridge Street (32) Victoria Road (26) John Street (22)	00:00:0 – 04:00:00	Saturday PM – Sunday AM	December	22

*Streets where only 1 occurrence has been reported have not been included in the Top 5

Table 13.

Occurrence Type:	Criminal Damage						
Year	Number of Occurrences	Top Beat	Top 5 Streets* (No. of Occurrences)	Peak Time	Peak Day	Peak Month	Avg Per Month
2009	95	DT18 (55)	Fleet Street (13) Victoria Road (12) Bridge Street (6) Belle Vue Road (5) High Street/Regent Street/Regent Circus/Fleming Way (4)	00:30:00 – 05:30:00	Saturday PM – Sunday AM	December	8
2010	74	DT18 (36)	Victoria Road (12) Fleet Street (10) High Street (5) Havelock Square (4) Brunel Plaza/Faringdon Road/Bath Road/Regent Street/Wood Street (3)	22:30:00 – 03:30:00	Saturday PM – Sunday AM	January	6
2011	61	DT18 (43)	Fleet Street (12) John Street (7) Victoria Road/Wood Street (5) Bridge Street (4)	00:30:00 – 04:00:00	Saturday PM – Sunday AM	April/October	5
2012	59	DT18 (39)	Fleet Street (13) Godwin Court / John Street / Regent Street (4) Victoria Road (3) Fleming Way (3) College Street/Union Street/Canal Walk/Wood Street/High Street (2)	00:00:00 – 04:00:00	Saturday PM – Sunday AM	September	5
2013	53	DT18 (30)	Victoria Road (7) Fleet Street / Wood Street (6) Bridge Street (4) Regent Street / North Street / Fleming Way (3) Commercial Road / Faringdon Road / Godwin Court / Canal Walk / High Street (2)	01:00:00 – 05:30:30	Saturday PM – Sunday AM	February	4
2014	63	DT18 (38)	Fleet Street (10) Victoria Road (9) Bridge Street (6) High Street (4) Cross Street / Wood Street / John Street (3)	00:30:00 – 06:00:00	Saturday PM – Sunday AM	March/ December	5

*Streets where only 1 occurrence has been reported have not been included in the Top 5

Table 14.

Occurrence Type:	Drug Offences						
Year	Number of Occurrences	Top Beat	Top 5 Streets* (No. of Occurrences)	Peak Time	Peak Day	Peak Month	Avg Per Month
2009	57	DT18 (54)	Fleet Street (24) Havelock Square (18) Bridge Street / Islington Street (2) -	22:00:00 – 00:30:00	Saturday PM – Sunday AM	April	5
2010	41	DT18 (36)	Fleet Street (11) Bridge Street / John Street / Havelock Square (6) High Street / Linden Court, Henry Street / Central Trading Estate, Signal Way (2) -	22:00:00 – 03:00:00	Friday PM – Saturday AM and Saturday PM – Sunday AM	April	3
2011	38	DT18 (33)	Bridge Street / Fleet Street (9) Regent Street (3) High Street / Havelock Square / High Street (2) -	23:00:00 – 02:00:00	Friday PM – Saturday AM	April	4
2012	66	DT18 (51)	Fleet Street (23) Wood Street (10) Bridge Street (9) John Street (4) Regent Street / Canal Walk (3)	21:00:00 – 02:30:00	Saturday PM – Sunday AM	December	6
2013	52	DT18 (38)	Fleet Street (15) Wood Street (6) Linden Court, Henry Street / Bridge Street (4) The Parade (3) High Street (2)	22:00:00 – 02:30:00	Friday PM – Saturday AM and Saturday PM – Sunday AM	December	4
2014	46	DT18 (34)	Fleet Street (14) Bridge Street / Wood Street (8) Queen Street / Victoria Road (3) -	21:30:00 – 02:00:00	Friday PM – Saturday AM	October	4

*Streets where only 1 occurrence has been reported have not been included in the Top 5

Occurrence Type:	Drunk & Disorderly						
Year	Number of Occurrences	Top Beat	Top 5 Streets (No. of Occurrences)	Peak Time	Peak Day	Peak Month	Avg Per Month
2009	48	DT18 (41)	Fleet Street (16) Bridge Street (7) Henry Street (5) John Street / Victoria Road (3) Fleming Way/Godwin Court/High Street (2)	00:00:00 – 03:00:00	Friday PM – Saturday AM and Saturday PM and Sunday AM	August	4
2010	100	DT18 (88)	Fleet Street (52) Havelock Square / Bridge Street / John Street (8) Regent Street (4) Victoria Road (3) Wood Street/High Street/Brunel Plaza/Hooper Place/Godwin Court/Linden Court (2)	00:00:00 – 04:00:00	Saturday PM and Sunday AM	December/October	8
2011	118	DT18 (89)	Fleet Street (40) John Street (14) Wood Street (13) Bridge Street (11) Victoria Road (7)	00:30:00 – 03:00:00	Friday PM – Saturday AM and Saturday PM and Sunday AM	December	10
2012	149	DT18 (117)	Fleet Street (67) Bridge Street (15) John Street (12) Wood Street (10) Godwin Court/Linden Court (6)	01:30:00 – 03:00:00	Saturday PM and Sunday AM	December	12
2013	162	DT18 (123)	Fleet Street (57) Bridge Street (27) Wood Street (17) Havelock Square / John Street (9) Regent Street (7)	00:00:00 – 03:30:00	Friday PM – Saturday AM	October	14
2014	122	DT18 (93)	Fleet Street (51) Bridge Street (19)	23:30:00 – 04:30:00	Saturday PM and Sunday AM	May	10

			Wood Street (17)				
			John Street (7)				
			Victoria Road (4)				

*Streets where only 1 occurrence has been reported have not been included in the Top 5

APPENDIX 1	
No.	Premises Name
1	BRUNEL ROOMS, 1 HAVELOCK SQUARE, SN11LE
2	FLEET STREET, SN11RQ
3	SIR DANIEL ARMS, FLEET STREET, SN11RQ
4	LIQUOR LOUNGE 16-17, FLEET STREET, SN11RQ
5	LONGS BAR 86-87, VICTORIA ROAD, SN13BB
6	REVOLUTION BAR, 51 BRIDGE STREET, SN11BL
7	BUSHWACKERS,2-4, FLEET STREET, SN11RQ
8	ALBION CLUB 62-64, BRIDGE STREET, SN11BT
9	25-27, JOHN STREET, SN11RT
10	YATES, 4950 BRIDGE STREET, SN11BL
11	THE SAVOY,38-40, REGENT STREET, SN11JL
12	KORKYS TAKEAWAY, 53 FLEET STREET, SN11RE
13	BAKER STREET, 25-27, WOOD STREET, SN14AN
14	OLD BANK BRASSERIE,18, WOOD STREET, SN14AB
15	SUJU, 28 HIGH STREET, SN13EP
16	LAVA LOUNGE 24-25, FLEET STREET, SN11RQ
17	KINGS ARMS HOTEL, 20 WOOD STREET, SN14AB
18	FANTASY 37-38, FLEET STREET, SN11RE
19	STEAM RAILWAY, 14 NEWPORT STREET, SN13DX
20	QUASAR, 15A HAVELOCK SQUARE, SN11LE
21	GROVES INN, 22-23, FLEET STREET, SN11RQ
22	BAR RIVA, 24-25, FLEET STREET, SN11RQ
23	SUNNY'S POOL CLUB, 43 FLEET STREET, SN11RE
24	MUSIC ENTERTAINMENT CULTURAL ARENA, REGENT CIRCUS, SN11PR
25	RUDIS WINE BAR, 19-21, REGENT CIRCUS, SN11PN
26	FOXIES XTREME, THEATRE SQUARE, SN11QN
27	PRINCE OF WALES, 8-9, UNION STREET, SN13LD
28	PINK ROOMS, 3-4, VICTORIA ROAD, SN13AJ
29	DREAM LOUNGE, 8-9, VICTORIA ROAD, SN13AJ
30	REGENT HOTEL, 151-152, VICTORIA ROAD, SN13BU
31	HOP INN, 7 DEVIZES STREET, SN14BJ
32	ROYAL OAK PH, 24 DEVIZES ROAD, SN14BQ
33	PLOUGH INN, 26 DEVIZES ROAD, SN14BQ
34	WHEATSHEAF, 32 NEWPORT STREET, SN13DP
35	PUNJAB CHICKEN, 61 BRIDGE STREET, SN11BT
36	STAR BAR, 7 WOOD STREET, SN14AN
37	THE VICTORIA, 88 VICTORIA ROAD, SN13BD
38	DOMINOS,17, HIGH STREET, SN13EG
39	LONDIS, 58 BRIDGE STREET, SN11BL
40	SAINSBURYS, 4 BRUNEL PLAZA, SN11LF
41	BOUTIQUE & THE BEACH, FLEET STREET, SN11RQ
42	JRC GLOBAL BUFFET, LINDEN COURT, HOLBROOK WAY, SN11BE
43	HAVELOCK NEWS, 49 HAVELOCK STREET, SN11SD
44	DEBENHAMS,1-11, THE PARADE, SN11BB
45	JOBAN NEWSAGENT, 44 FLEET STREET, SN11RE
46	MEDINA, 6-7, THEATRE SQUARE, SN11QN
47	THE ARTS CENTRE, 6 DEVIZES ROAD, SN14BJ
48	HOT CHA, 37 REGENT CIRCUS, SN11PX

49	MARKS & SPENCER, 81 REGENT STREET, SN11JY
50	SPICE, 90 VICTORIA ROAD, SN13BD
51	MCKENZIES, 16 WOOD STREET, SN14AB
52	THE MAILCOACH, 59 FLEET STREET, SN11RA
53	PIRI PIRI, 29 HAVELOCK STREET, SN11SD
54	CO-OPERATIVE FOOD,49-51, 49 REGENT STREET, SN11JS
55	THE APARTMENT,16-18, HAVELOCK SQUARE, SN11LE
56	BELL HOTEL, 24 HIGH STREET, SN13EP
57	B H S,23-25, REGENT STREET, SN11JL
58	THE BROADWALK, 32 BRIDGE STREET, SN11BP
59	EXPRESS BY HOLIDAY INN, BRIDGE STREET, SN11BT
60	GANSTERS POOL AND SNOOKER, 15A HAVELOCK SQUARE, SN11LE
61	ELLINGTONS, 25 BRIDGE STREET, SN11BP
62	MENZIES HOTEL, FLEMING WAY, SN11TN
63	THE PIG ON THE HILL, 8 DEVIZES ROAD, SN14BH
64	THE PLUM TREE,42, REGENT STREET, SN11JL
65	OLD TOWN TRADERS, WOOD STREET, SN14AN
66	CREATION KEBABS, 28 JOHN STREET, SN11RT
67	HERBIES PIZZA'S, 11 VICTORIA ROAD, SN13AJ
68	KHYBER RESTAURANT,5-6, 5 VICTORIA ROAD, SN13AJ
69	MECCA BINGO HALL, REGENT CIRCUS, SN11PR
70	TENNESSEE TAKE AWAY, 10 VICTORIA ROAD, SN13AJ
71	MARMARIS KEBAB, 57 DEVIZES ROAD, SN14BD
72	SODA, 2 HOOPER PLACE,NEWPORT STREET, SN13RA
73	BANQUET BUFFET, 40-42, REGENT STREET, SN11JL
74	ABBY'S INDIAN RESTAURANT, 5 FARINGDON ROAD, SN15AR
75	ASHOKA,16-17, BRIDGE STREET, SN11BU
76	BAGUETTE BAR, 44 PROSPECT PLACE, SN13LG
77	KWALITY OFF LICENCE, 63 VICTORIA ROAD, SN13BB
78	BALUAS, 9 WOOD STREET, SN14AN
79	BEST BURRITZOZ, 2 THEATRE SQUARE, SN11QN
80	BEST BURRITOS, 2 HAVELOCK SQUARE, SN11LE
81	BIPLOB RESTAURANT, 14 WOOD STREET, SN14AB
82	BLUES RESTAURANT, 51 HAVELOCK STREET, SN11SD
83	BOOTS THE CHEMIST, 3 BRUNEL PLAZA, SN11LF
84	BHS, 34 THE PARADE, SN11BA
85	SUPER PIZZA, 39 FLEET STREET, SN11RE
86	SUBWAY, 59-60, BRIDGE STREET, SN11BT
87	ROOSTERS PIRI PIRI, 13-14, FLEET STREET, SN11RQ
88	PIZZA EXPRESS, 5 BATH ROAD, SN14AS
89	THE CENTRAL FISH FRY, 28 JOHN STREET, SN11RT
90	CHERRY DELI, 114 VICTORIA ROAD, SN13BH
91	CONNIES CHINESE RESTAURANT, 53 DEVIZES ROAD, SN14BG
92	THE CO-OPERATIVE FOOD, 28 HIGH STREET, SN13EG
93	COSMOS, LINDEN COURT, SN11BE
94	CURRY GARDEN, 90 VICTORIA ROAD, SN13BD
95	DA VINCI,62-64, FLEET STREET, SN11RA
96	POUNDLAND, 23-25, REGENT STREET, SN11JL
97	HAPPY KEBABS, 7 VICTORIA ROAD, SN13AJ
98	FABIOS RESTAURANT, 15 BATH ROAD, SN14AS

99	MINI-MART, 17 FARINGDON ROAD, SN15AR
100	THE FLAG, 31 BRIDGE STREET, SN11BP
101	FRATELLOS, 12 VICTORIA ROAD, SN13AJ
102	GAETANOS, 131 VICTORIA ROAD, SN13BU
103	GHANDI, 2 VICTORIA ROAD, SN13AJ
104	THE GLASSHOUSE, 25 BRIDGE STREET, SN11BP
105	GOLDEN BELL, 56 DEVIZES ROAD, SN14BD
106	GUSTO PANINI, 11 QUEEN VICTORIA HOUSE,VICTORIA ROAD, SN13BG
107	HAVELOCK NEWS, 2D, HAVELOCK SQUARE, SN11LE
108	SWINDON TOWN CLUB, 8A HIGH STREET, SN13EP
109	ICELAND, 15 HAVELOCK SQUARE, SN11LE
110	IL CAPRICORNO, 26 HIGH STREET, SN13EP
111	INCOGNITO, 20 FLEET STREET, SN11RQ
112	JADE GARDEN, UNIT 75-76, GODWIN COURT, SN14BS
113	KIRSTY'S CAFE BAR, 43 HAVELOCK STREET, SN11SD
114	LA CASA, 6 DEVIZES ROAD, SN14BJ
115	LOS GATOS, 23 WOOD STREET, SN14AN
116	MAGNUM WINES, 22 WOOD STREET, SN14AB
117	MANUEL'S, 63 DEVIZES ROAD, SN14BD
118	MARIOS, 7 WOOD STREET, SN14AN
119	MARTIN MCCOLL,124-126, 124 VICTORIA ROAD, SN13BH
120	GALSHAN BALTI (MELA), 122 VICTORIA ROAD, SN13BH
121	MONSOON RESTAURANT, 13 FARINGDON ROAD, SN15AR
122	MOSHAN ISLAND GRILL, 33-34, NEWPORT STREET, SN13DP
123	MR COD, 130 VICTORIA ROAD, SN13BU
124	NEARBY STORES, 58 BRIDGE STREET, SN11BL
125	POP, 2-4, FLEET STREET, SN11RQ
126	OLD TOWN KEBABS,17-21, HIGH STREET, SN13EG
127	PARASOL RESTAURANT, 96-97, COMMERCIAL ROAD, SN15PL
128	PASHA RESTAURANT,53, FLEET STREET, SN11RE
129	PEERA, 13-14, FLEET STREET, SN11RL
130	PIPERS ARMS, 8 DEVIZES ROAD, SN14BH
131	CURRY ACE, 136 VICTORIA ROAD, SN13BU
132	PIZZA PIZZA, 61 DEVIZES ROAD, SN14BD
133	PIZZA GO GO, 31 FARINGDON ROAD, SN15AR
134	PURPLE MANGO, 1 VICTORIA ROAD, SN13AJ
135	RIFT & CO, 51-53, BRIDGE STREET, SN11BL
136	R A F CLUB,41-43, BELLE VUE ROAD, SN13HN
137	RUCHI, 89 VICTORIA ROAD, SN13BD
138	RUDIS WINE BAR, 19-21, REGENT CIRCUS, SN11PN
139	RUSH,18-19, FLEET STREET, SN11RQ
140	SCAN-LINK, 41 BATH ROAD, SN14AS
141	SPAR, 35 REGENT STREET, SN11JL
142	SPICEY BITES, 116 VICTORIA ROAD, SN13BH
143	UNIT 72-74, GODWIN COURT, SN14BS
144	THE STUDIO, 2 HOOPER PLACE,NEWPORT STREET, SN13RA
145	SUBWAY SANDWICH BAR, 42 HAVELOCK STREET, SN11SD
146	SUBWAY, 2 HOOPER PLACE,NEWPORT STREET, SN13RA
147	SUBWAY,9, REGENT CIRCUS, SN11PN
148	SUGAR CELEBRATIONS, 37 FARINGDON ROAD, SN15AR

149	SWANDOWN HOTEL, 36-37, VICTORIA ROAD, SN13AS
150	THE TOWN HALL STUDIOS, REGENT CIRCUS, SN11QF
151	SWINDON RENDEZVOUS 12-12A, THEATRE SQUARE, SN11QN
152	39 FARINGDON ROAD, SN15AR
153	TESCO METRO, 13-17, THE PARADE, SN11BB
154	THAI ORCHID, 133-134, VICTORIA ROAD, SN13BU
155	HALL OF FITNESS, 19, FLEET STREET, SN11RQ
156	VILLA MUNDI, 47 HAVELOCK STREET, SN11SD
157	WOODS CAFE, 29 WOOD STREET, SN14AN
158	WYVERN THEATRE, THEATRE SQUARE, SN11QN

APPENDIX 2

See attached NTE s.35 and bail map

Appendix 3.

Nature of licensed premises operating at any particular time in the Swindon Town Centre and Old Town Zone

On Licence Premises

SIR DANIEL ARMS, FLEET STREET, SN11RQ
LIQUOR LOUNGE 16-17, FLEET STREET, SN11RQ
LONGS BAR 86-87, VICTORIA ROAD, SN13BB
RIFT and CO, 51 BRIDGE STREET, SN11BL
POP,2-4, FLEET STREET, SN11RQ
ROARING DONKEY, ALBERT STREET
CASBAH, 25-27, JOHN STREET, SN11RT
YATES, 4950 BRIDGE STREET, SN11BL
THE SAVOY,38-40, REGENT STREET, SN11JL
BAKER STREET, 25-27, WOOD STREET, SN14AN
OLD BANK BRASSERIE,18, WOOD STREET, SN14AB
SUJU, 28 HIGH STREET, SN13EP
LAVA LOUNGE 24-25, FLEET STREET, SN11RQ
KINGS ARMS HOTEL, 20 WOOD STREET, SN14AB
FANTASY 37-38, FLEET STREET, SN11RE
STEAM RAILWAY, 14 NEWPORT STREET, SN13DX
GROVES INN, 22-23, FLEET STREET, SN11RQ
SUNNY'S POOL CLUB, 43 FLEET STREET, SN11RE
MUSIC ENTERTAINMENT CULTURAL ARENA, REGENT CIRCUS, SN11PR
RUDIS WINE BAR, 19-21, REGENT CIRCUS, SN11PN
FOXIES XTREME, THEATRE SQUARE, SN11QN
THE BEEHIVE, EASCOTT HILL SN13LD
VIP, 3-4, VICTORIA ROAD, SN13AJ
DREAM LOUNGE, 8-9, VICTORIA ROAD, SN13AJ
REGENT HOTEL, 151-152, VICTORIA ROAD, SN13BU
HOP INN, 7 DEVIZES STREET, SN14BJ
ROYAL OAK PH, 24 DEVIZES ROAD, SN14BQ
PLOUGH INN, 26 DEVIZES ROAD, SN14BQ
WHEATSHEAF, 32 NEWPORT STREET, SN13DP
STAR BAR, 7 WOOD STREET, SN14AN
THE VICTORIA, 88 VICTORIA ROAD, SN13BD
BOUTIQUE & THE BEACH, FLEET STREET, SN11RQ
MEDINA, 6-7, THEATRE SQUARE, SN11QN
THE ARTS CENTRE, 6 DEVIZES ROAD, SN14BJ
MCKENZIES, 16 WOOD STREET, SN14AB
THE MAILCOACH, 59 FLEET STREET, SN11RA
BELL HOTEL, 24 HIGH STREET, SN13EP
THE BROADWALK, 32 BRIDGE STREET, SN11BP
EXPRESS BY HOLIDAY INN, BRIDGE STREET, SN11BT
ELLINGTONS, 25 BRIDGE STREET, SN11BP
MENZIES HOTEL, FLEMING WAY, SN11TN
THE PIG ON THE HILL, 8 DEVIZES ROAD, SN14BH
OLD TOWN TRADERS, WOOD STREET, SN14AN
MECA, REGENT CIRCUS, SN11PR

SODA, 2 HOOPER PLACE,NEWPORT STREET, SN13RA
RUDIS WINE BAR, 19-21, REGENT CIRCUS, SN11PN
RUSH,18-19, FLEET STREET, SN11RQ
SWANDOWN HOTEL, 36-37, VICTORIA ROAD, SN13AS
THE TOWN HALL STUDIOS, REGENT CIRCUS, SN11QF
WYVERN THEATRE, THEATRE SQUARE, SN11QN
TOUCH,19, FLEET STREET, SN11RQ
THE ROLLESTON, COMMERCIAL ROAD, SN1
LEVEL 3, COMMERCIAL ROAD, SN1
THE GODDARD ARMS, HIGH STREET, SN1 3EP

Late Night Refreshment

CREATION KEBABS, 28 JOHN STREET, SN11RT
HERBIES PIZZA'S, 11 VICTORIA ROAD, SN13AJ
TENNESSEE TAKE AWAY, 10 VICTORIA ROAD, SN13AJ
MARMARIS KEBAB, 57 DEVIZES ROAD, SN14BD
PUNJAB CHICKEN, 61 BRIDGE STREET, SN11BT
ASHOKA,16-17, BRIDGE STREET, SN11BU
BEST BURRITOZ, 2 THEATRE SQUARE, SN11QN
BEST BURRITOS, 2 HAVELOCK SQUARE, SN11LE
SUPER PIZZA, 39 FLEET STREET, SN11RE
DOMINOS, 17 HIGH STREET, SN1 3EG
ROOSTERS PIRI PIRI, 13-14, FLEET STREET, SN11RQ
KORKYS TAKEAWAY, 53 FLEET STREET, SN11RE
HAPPY KEBABS, 7 VICTORIA ROAD, SN13AJ
MR COD, 130 VICTORIA ROAD, SN13BU
OLD TOWN KEBABS,17-21, HIGH STREET, SN13EG
PIZZA PIZZA, 61 DEVIZES ROAD, SN14BD
PIZZA GO GO, 31 FARINGDON ROAD, SN15AR
SUBWAY SANDWICH BAR, 42 HAVELOCK STREET, SN11SD
SUBWAY, 2 HOOPER PLACE,NEWPORT STREET, SN13RA
SUBWAY,9, REGENT CIRCUS, SN11PN

Off Licence

LONDIS, 58 BRIDGE STREET, SN11BL
SAINSBURYS, 4 BRUNEL PLAZA, SN11LF
HAVELOCK NEWS, 49 HAVELOCK STREET, SN11SD
DEBENHAMS,1-11, THE PARADE, SN11BB
JOBAN NEWSAGENT, 44 FLEET STREET, SN11RE
MARKS & SPENCER, 81 REGENT STREET, SN11JY
CO-OPERATIVE FOOD,49-51, 49 REGENT STREET, SN11JS
BOOTS THE CHEMIST, 3 BRUNEL PLAZA, SN11LF
BHS, 34 THE PARADE, SN11BA
CHERRY DELI, 114 VICTORIA ROAD, SN13BH
THE CO-OPERATIVE FOOD, 28 HIGH STREET, SN13EG
POUNDLAND, 23-25, REGENT STREET, SN11JL
MINI-MART, 17 FARINGDON ROAD, SN15AR

HAVELOCK NEWS, 2D, HAVELOCK SQUARE, SN11LE
ICELAND, 15 HAVELOCK SQUARE, SN11LE
MAGNUM WINES, 22 WOOD STREET, SN14AB
MARTIN MCCOLL, 124-126, 124 VICTORIA ROAD, SN13BH
SPAR, 35 REGENT STREET, SN11JL
SUGAR CELEBRATIONS, 37 FARINGDON ROAD, SN15AR
KWALITY OFF LICENCE, 63 VICTORIA ROAD, SN13BB
BALUAS, 9 WOOD STREET, SN14AN
TESCO METRO, 13-17, THE PARADE, SN11BB

Restaurant

JRC GLOBAL BUFFET, LINDEN COURT, HOLBROOK WAY, SN11BE
HOTCHA, 37 REGENT CIRCUS, SN11PX
SPICE, 90 VICTORIA ROAD, SN13BD
PIRI PIRI, 29 HAVELOCK STREET, SN11SD
BANQUET BUFFET, 42, REGENT STREET, SN11JL
KHYBER RESTAURANT, 5-6, 5 VICTORIA ROAD, SN13AJ
ABBY'S INDIAN RESTAURANT, 5 FARINGDON ROAD, SN15AR
THE CENTRAL FISH FRY, 28 JOHN STREET, SN11RT
ASIANA, HOOPERS PLACE, SN1 4AS
RIOS, BRIDGE STREET, SN1
BIPOB RESTAURANT, 14 WOOD STREET, SN14AB
BLUES RESTAURANT, 51 HAVELOCK STREET, SN11SD
PIZZA EXPRESS, 5 BATH ROAD, SN14AS
CONNIES CHINESE RESTAURANT, 53 DEVIZES ROAD, SN14BG
CURRY GARDEN, 90 VICTORIA ROAD, SN13BD
YUME, VICTORIA ROAD, SN1
NANDOS, REGENT CIRCUS
BRAZILIAN RESTAURANT, VICTORIA ROAD
COAL, REGENT CIRCUS
ASK ITALIAN, REGENT CIRCUS
GOURMET BURGER KITCHEN, REGENT CIRCUS
IL CAPRICORNO, 26 HIGH STREET, SN13EP
DA VINCI, 62-64, FLEET STREET, SN11RA
JIMMYS, REGENT CIRCUS
PREZZO, REGENT CIRCUS
FABIOS RESTAURANT, 15 BATH ROAD, SN14AS
FRATELLOS, 12 VICTORIA ROAD, SN13AJ
GAETANOS, 131 VICTORIA ROAD, SN13BU
GOLDEN BELL, 56 DEVIZES ROAD, SN14BD
GUSTO PANINI, 11 QUEEN VICTORIA HOUSE, VICTORIA ROAD, SN13BG
JADE GARDEN, UNIT 75-76, GODWIN COURT, SN14BS
KIRSTY'S CAFE BAR, 43 HAVELOCK STREET, SN11SD
LA CASA, 6 DEVIZES ROAD, SN14BJ
LOS GATOS, 23 WOOD STREET, SN14AN
MARIOS, 7 WOOD STREET, SN14AN
GALSHAN BALTI (MELA), 122 VICTORIA ROAD, SN13BH
MONSOON RESTAURANT, 13 FARINGDON ROAD, SN15AR

MOSHAN ISLAND GRILL, 33-34, NEWPORT STREET, SN13DP
CURRY ACE, 136 VICTORIA ROAD, SN13BU
PARASOL RESTAURANT, 96-97, COMMERCIAL ROAD, SN15PL
RUCHI, 89 VICTORIA ROAD, SN13BD
SPICEY BITES, 116 VICTORIA ROAD, SN13BH
SWINDON RENDEZVOUS 12-12A, THEATRE SQUARE, SN11QN
THAI ORCHID, 133-134, VICTORIA ROAD, SN13BU
WOODS CAFE, 29 WOOD STREET, SN14AN

Club premises

SWINDON TOWN CLUB, 8A HIGH STREET, SN13EP
R A F CLUB, 41-43, BELLE VUE ROAD, SN13HN
ALBION CLUB 62-64, BRIDGE STREET, SN11BT